

GW 3

File No.

T 23 R 15

20

DUPLICATE

County Chouteau

STATE OF MONTANA
ADMINISTRATOR OF GROUNDWATER CODE

RECEIVED
JAN 7 1964

OFFICE OF STATE ENGINEER STATE ENGINEER

NOTICE OF COMPLETION OF GROUNDWATER APPROPRIATION WITHOUT WELL

(Under Chapter 237 Montana Session Laws, 1961)

Date of Appropriation of Groundwater About 1898

Owner Lawrence B. Green

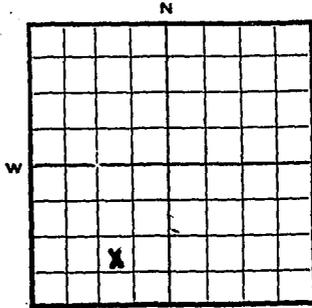
Address Big Sandy, Montana

Contractor (if any)

Address of Contractor

Date Started Aug. 1963 Date Completed Aug. 1963

Describe means of obtaining groundwater without a well "as by sub-irrigation and other natural processes". Include depth to water when applicable. A developed spring. Concrete box and 2 inch steel pipe.



NW 1/4 Sec. 20 T. 22 R. 15

Indicate point of appropriation and place of use, if possible.

Quantity of water developed and used with explanation of method used to measure or estimate such amount. If use is intermittent estimate approximate lengths of periods of use Irrigating: Constantly in summer; used only for stock water during winter months. The spring is siphoned by electric pump. 1500 gallons per hr.

Signature of Owner Lawrence B. Green

Date Dec. 30, 1963

This form to be prepared by contractor (if any), otherwise by the owner.

Three copies of this notice are to be filed with the County Clerk and Recorder of the county in which the works are located.

Please answer all questions. If not applicable, so state, otherwise the form will be returned.

Original to the County Clerk and Recorder; duplicate to the State Engineer; Triplicate to the School of Mines and Quadruplicate for the Appropriator.


26153

APR 1963

Lawrence B. Green
Big Sandy, Montana

APR 1963

A developed spring
but with a steel pipe



APR 1963

The spring is 1200 feet
from the house
The spring is 1200 feet
from the house
The spring is 1200 feet
from the house

Lawrence B. Green
Big Sandy, Montana

This form to be prepared by contractor (if any) observing the work.
This copy to be filed with the County Clerk and Recorder at the county in
which the work is located.
Please answer all questions. If not applicable, so state. Otherwise the form will be returned
Original to the County Clerk and Recorder; duplicate to the State Engineer; triplicate to the
School Superintendent.

STATE OF MONTANA
COUNTY OF CHOUTEAU
Filed DEC 30 1963
at 10:00 o'clock AM
George W. Henry
County Clerk
By 200 Deputy
Paid

File No.

DUPLICATE

T. 28 R. 15 30

County CHOUTEAU

RECEIVED
DEC 23 1963

STATE ENGINEER

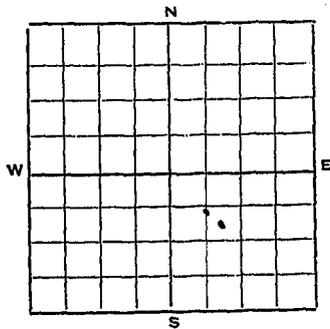
STATE OF MONTANA
ADMINISTRATOR OF GROUNDWATER CODE
OFFICE OF STATE ENGINEER

DECLARATION OF VESTED GROUNDWATER RIGHTS

(Under Chapter 237, Montana Session Laws, 1961)

1. EDWARDS ENTERPRISES, INC. of BIG SANDY
(Name of Appropriator) (Address) (Town)

County of CHOUTEAU State of MONTANA
have appropriated groundwater according to the Montana laws in effect prior to January 1, 1962, as follows:



NW 1/4 Sec. 30 T. 28 R. 15

Indicate point of appropriation and place of use, if possible. Each small square represents 10 acres.

2. The beneficial use on which the claim is based

LIVESTOCK WATER & DOMESTIC

3. Date or approximate date of earliest beneficial use; and how continuous the use has been

CONTINUOUS SINCE JULY 1959

4. The amount of groundwater claimed (in miner's inches or gallons per minute)

TWO G.P.M.

5. If used for irrigation, give the acreage and description of the lands to which water has been applied and name of the owner thereof

6. The means of withdrawing such water from the ground and the location of each well or other means of withdrawal

ELECTRIC-DRIVEN PUMPS

7. The date of commencement and completion of the construction of the well, wells, or other works for withdrawal of groundwater

JUNE-JULY 1959

8. The depth of water table

SIX FEET

9. So far as it may be available, the type, size and depth of each well or the general specifications of any other works for the withdrawal of groundwater

ONE WELL EIGHT FEET DEEP SIX FEET DIAM.
ONE WELL TWELVE FEET DEEP FIVE FEET DIAM.

10. The estimated amount of groundwater withdrawn each year

700,000 GAL.

11. The log of formations encountered in the drilling of each well if available

12. Such other information of a similar nature as may be useful in carrying out the policy of this act, including reference to book and page of any county record

Signature of Owner: *Bill Edwards Secy*
Date: *Nov 18, 1963*

Three copies to be filed by the owner with the County Clerk and Recorder of the county in which the well is located.

Please answer all questions. If not applicable, so state, otherwise the form will be returned.

Original to the County Clerk and Recorder; duplicate to the State Engineer; Triplicate to the School of Mines and Quadruplicate for the Appropriator.

JW3

File No.

DUPLICATE

T. 28 R. 15

County CHOUTEAU

RECEIVED
DEC 23 1963

STATE OF MONTANA
ADMINISTRATOR OF GROUNDWATER CODE
OFFICE OF STATE ENGINEER

Notice of Completion of Groundwater Appropriation
Without Well

(Under Chapter 237 Montana Session Laws, 1961)

Date of Appropriation of Groundwater July 10, '63

EDWARDS ENTERPRISES Address BIG SANDY, MONT

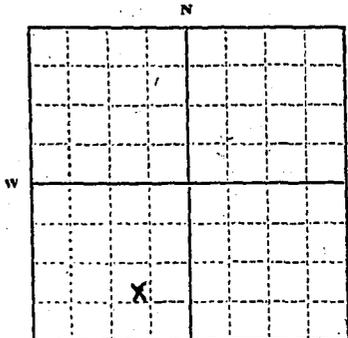
Contractor (if any)

Address of Contractor

Date Started July 5, '63 Date Completed July 10, '63

Describe means of obtaining groundwater without a well "as by sub-irrigation and other natural processes". Include depth to water when applicable.

SURFACE SPRING, MADE USABLE
BY COLLECTION BOX, PIPED TO
STOCK TANK



SE 1/4 Sec. 33 T. 28 R. 15
Indicate point of appropriation
and place of use, if possible.

Quantity of water developed and used with explanation of method used to measure or estimate such amount. If use is intermittent

estimate approximate lengths of periods of use.

YIELD 3 G.P.M. MEASURED
AT PIPE, USED DURING
GRAZING SEASON

Signature of Owner. Rich Edwards, Secy

Date. Nov 18, '63

This form to be prepared by contractor (if any), otherwise by the owner.

Three copies of this notice are to be filed with the County Clerk and Recorder of the county in which the works are located.

Please answer all questions. If not applicable, so state, otherwise the form will be returned.

Original to the County Clerk and Recorder; duplicate to the State Engineer; Triplicate to the Montana Bureau of Mines and Geology and Quadruplicate for the Appropriator.

346477

STATE OF MONTANA,
COUNTY OF CHOUTEAU.

Filed Oct 19 1963 19

at 11:30 o'clock A. M.

by George W. Hasty
County Clerk

by Luna M. Harris Deputy

2.00 Paid

[Faint, illegible handwritten text, possibly a signature or address]

File No.

T. 34 R. 3 ²⁵

DUPLICATE

STATE OF MONTANA
ADMINISTRATOR OF GROUNDWATER CODE
OFFICE OF STATE ENGINEER

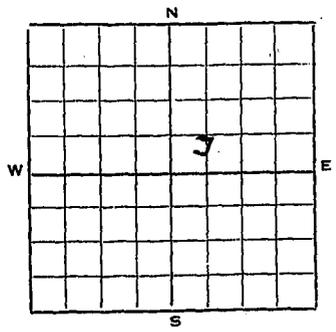
County Chouteau
RECEIVED
JAN 7 1964

DECLARATION OF VESTED GROUNDWATER RIGHTS
(Under Chapter 237, Montana Session Laws, 1961)

STATE ENGINEER

1. Paul H. Halloran (Name of Appropriator), of Bozeman (Address), Mont (Town)

County of Chouteau State of Montana
have appropriated groundwater according to the Montana laws in effect prior to January 1, 1962, as follows:



S. 1/4 NW 1/4 Sec 26 T. 27 R. 3
Indicate point of appropriation and place of use, if possible. Each small square represents 10 acres.

2. The beneficial use on which the claim is based livestock

3. Date or approximate date of earliest beneficial use; and how continuous the use has been Oct 4, 1956

4. The amount of groundwater claimed (in miner's inches or gallons per minute) 1200 gal per day

5. If used for irrigation, give the acreage and description of the lands to which water has been applied and name of the owner thereof none

6. The means of withdrawing such water from the ground and the location of each well or other means of withdrawal jet pump

7. The date of commencement and completion of the construction of the well, wells, or other works for withdrawal of groundwater Sept 15 - 1956

8. The depth of water table 17 ft

9. So far as it may be available, the type, size and depth of each well or the general specifications of any other works for the withdrawal of groundwater 4 ft galvanized culvert

10. The estimated amount of groundwater withdrawn each year 200,000

11. The log of formations encountered in the drilling of each well if available none

12. Such other information of a similar nature as may be useful in carrying out the policy of this act, including reference to book and page of any county record none

Signature of Owner Emmie Spahr by Robert Soltichon
Date 12/30-1963

Three copies to be filed by the owner with the County Clerk and Recorder of the county in which the well is located.

Please answer all questions. If not applicable, so state, otherwise the form will be returned.

Original to the County Clerk and Recorder; duplicate to the State Engineer; Triplicate to the School of Mines and Quadruplicate for the Appropriator.

26186

1. The general use or which the claimant has been using the water.

2. Date of approximate date of earliest beneficial use of the water.

3. The amount of groundwater claimed (in number of acres or gallons per minute).

4. If used for irrigation give the acreage and description of the lands to which water has been applied and name of the owner thereof.

5. The means of withdrawing such water from the ground and the location of each well or other means of withdrawal.

6. The date of construction and completion of the well, wells or other works for withdrawal of groundwater.


7. The depth of water table.

8. So far as it may be available the type, size and depth of each well or the general specifications of any other works for the withdrawal of groundwater.

9. The estimated amount of groundwater withdrawn each year.

10. The type of formation encountered in the drilling of each well if available.

11. Such other information of a similar nature as may be useful in carrying out the policy of this act, including reference to book and page of any county record.



Indicate point of appropriation and name of well if possible. Each small square represents 10 acres.

Signature of Owner

at _____

County Clerk

at _____

County Clerk

at _____

County Clerk

346889

STATE OF MONTANA

COUNTY OF CHOUTEAU, ss.

Filed DEC 30 1963

at 1:00 o'clock P

George W. [Signature]

County Clerk

at 2:00 o'clock P

[Signature]

County Clerk

File No. _____

DUPLICATE

T. 27 R. 3 31

County Chouteau

STATE OF MONTANA
ADMINISTRATOR OF GROUNDWATER CODE
OFFICE OF STATE ENGINEER

RECEIVED
JAN 7 1964
STATE ENGINEER

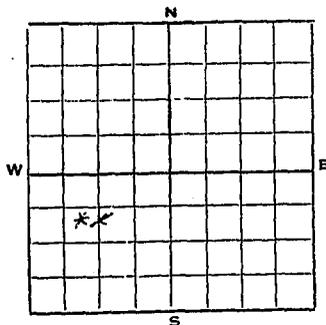
DECLARATION OF VESTED GROUNDWATER RIGHTS

(Under Chapter 237, Montana Session 1961)

1. John J. McLean of Box 42 Brady
(Name of Appropriator) (Address) (Town)

County of Chouteau State of Mont.

have appropriated groundwater according to the Montana laws in effect prior to January 1, 1962, as follows:



S.W. 1/4 Sec. 31 T. 27 R. 3E

Indicate point of appropriation and place of use, if possible. Each small square represents 10 acres.

2. The beneficial use on which the claim is based
stock water

3. Date or approximate date of earliest beneficial use; and how continuous the use has been
1920
dry years only

4. The amount of groundwater claimed (in miner's inches or gallons per minute)
5 g.p.m.

5. If used for irrigation, give the acreage and description of the lands to which water has been applied and name of the owner thereof
not applicable

6. The means of withdrawing such water from the ground and the location of each well or other means of withdrawal
gasoline driven pump

7. The date of commencement and completion of the construction of the well, wells, or other works for withdrawal of groundwater
unknown

8. The depth of water table
22 ft.

9. So far as it may be available, the type, size and depth of each well or the general specifications of any other works for the withdrawal of groundwater
dug wells 4 ft. in dia.

10. The estimated amount of groundwater withdrawn each year
50,000

11. The log of formations encountered in the drilling of each well if available
none

12. Such other information of a similar nature as may be useful in carrying out the policy of this act, including reference to book and page of any county record
none

Signature of Owner John J. McLean

Date Dec 28, 1963


Three copies to be filed by the owner with the County Clerk and Recorder of the county in which the well is located.

Please answer all questions. If not applicable, so state, otherwise the form will be returned.

Original to the County Clerk and Recorder; duplicate to the State Engineer; Triplicate to the School of Mines and Quadruplicate for the Appropriator.

County of Chouteau State of Montana
have approved groundwater according to the Montana laws in effect in January 1, 1963 as follows:

1. The beneficial use on which the claim is based
Water for irrigation
2. Date of approximate date of earliest beneficial user and how continuous the use has been
1920
3. The amount of groundwater claimed (in inches or gallons per minute)
20 gpm
4. If used for irrigation give the acreage and description of the lands to which water has been applied and name of the owner thereof
100 acres
5. The area of withdrawing water from the ground and the location of each well or other means of withdrawal
100 acres
6. The date of commencement and completion of the construction of the well, wells or other works for withdrawal of groundwater
1963
7. The depth of water table
100 ft
8. Set as it may be available for type and depth of each well or the general specifications of any other works for the withdrawal of groundwater
100 ft
9. The estimated amount of groundwater withdrawn each year
20 gpm
10. The log of formation encountered in the drilling of each well if available
100 ft



Indicate point of appropriation and place of use, if possible. Each small square represents 10 acres.

Such other information of a similar nature may be useful in carrying out the policy of this act, including location of the well, wells or other works for the withdrawal of groundwater.

STATE OF MONTANA, 7th DISTRICT
COUNTY OF CHOUTEAU
DEC 31 1963

Filed 8:00 at 9 o'clock A.M.

George W. Henry
County Clerk

Approved by the Board of Commissioners of the County of Chouteau, Montana, on this 20 day of December, 1963.

File No.

T. 27 North R. 4 East

DUPLICATE

County... Chouteau

STATE OF MONTANA
ADMINISTRATOR OF GROUNDWATER CODE
OFFICE OF STATE ENGINEER

RECEIVED
JAN 7 1964

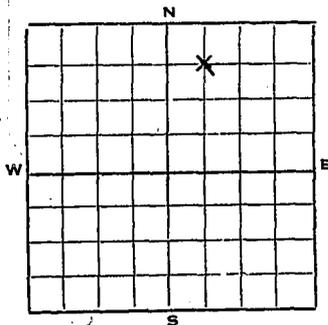
STATE ENGINEER

DECLARATION OF VESTED GROUNDWATER RIGHTS

(Under Chapter 237, Montana Session Laws, 1961)

1. INGA AABAK, of 1021 Second Avenue North, Great Falls
(Name of Appropriator) (Address) (Town)

County of Cascade State of Montana
have appropriated groundwater according to the Montana laws in effect prior to January 1, 1962, as follows:



NE 1/4 Sec. 5 T. 27 R. 4E

Indicate point of appropriation and place of use, if possible. Each small square represents 10 acres.

2. The beneficial use on which the claim is based Home cattle spraying

3. Date or approximate date of earliest beneficial use; and how continuous the use has been 1885 has been in continuous use

4. The amount of groundwater claimed, (in miner's inches or gallons per minute) 3 to 5 gal per minute

5. If used for irrigation, give the acreage and description of the lands to which water has been applied and name of the owner thereof not used

6. The means of withdrawing such water from the ground and the location of each well or other means of withdrawal Pumps

7. The date of commencement and completion of the construction of the well, wells, or other works for withdrawal of groundwater Dug 18 85 by J. B. Song Shay Co

8. The depth of water table 12 ft

9. So far as it may be available, the type, size and depth of each well or the general specifications of any other works for the withdrawal of groundwater 2 3/4 ft deep 6 ft casing

10. The estimated amount of groundwater withdrawn each year 500,000 gallons

11. The log of formations encountered in the drilling of each well if available not available

12. Such other information of a similar nature as may be useful in carrying out the policy of this act, including reference to book and page of any county record none known

Signature of Owner Inga Aabak

Date December 23, 1963

Three copies to be filed by the owner with the County Clerk and Recorder of the county in which the well is located.

Please answer all questions. If not applicable, so state, otherwise the form will be returned.

Original to the County Clerk and Recorder; duplicate to the State Engineer; Triplicate to the School of Mines and Quadruplicate to the Appropriator.

File No. _____

T. 27 North 4 East

DUPLICATE

County CHOUTEAU

STATE OF MONTANA
ADMINISTRATOR OF GROUNDWATER CODE
OFFICE OF STATE ENGINEER

RECEIVED
OCT 22 1963

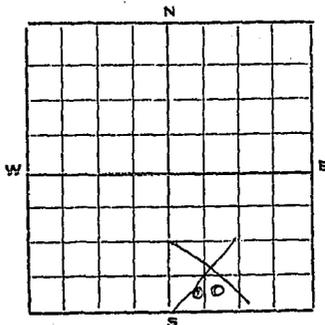
STATE ENGINEER

DECLARATION OF VESTED GROUNDWATER RIGHTS

(Under Chapter 237, Montana Session Laws, 1961)

1. Lettie M. Barnes of Fort Benton, Montana
(Name of Appropriator) (Address) (Town)

County of Chouteau State of Montana
have appropriated groundwater according to the Montana laws in effect prior to January 1, 1962, as follows:



SW 1/4 Sec. 13, T. 27 N., R. 7E

Indicate point of appropriation and place of use, if possible. Each small square represents 10 acres.

2. The beneficial use on which the claim is based domestic use and stock water

3. Date or approximate date of earliest beneficial use; and how continuous the use has been first appropriated in July 1910 and used continually since

4. The amount of groundwater claimed (in miner's inches or gallons per minute) 5 gallons per minute

5. If used for irrigation, give the acreage and description of the lands to which water has been applied and name of the owner thereof one acre of garden in SW 1/4 Sec. 13, T. 27 N., R. 7E

6. The means of withdrawing such water from the ground and the location of each well or other means of withdrawal two dug wells fitted with pumps

7. The date of commencement and completion of the construction of the well, wells, or other works for withdrawal of groundwater July 1910, dug to depth of 27 feet and other dug near by in 1925 to a depth of 26 feet;

8. The depth of water table 18 feet

9. So far as it may be available, the type, size and depth of each well or the general specifications of any other works for the withdrawal of groundwater one well dug to depth of 27 feet and curbed, other dug to depth of 26 feet and curbed; both fitted with hand pumps, one windmill;

10. The estimated amount of groundwater withdrawn each year 50,000 gallons

11. The log of formations encountered in the drilling of each well if available none available

12. Such other information of a similar nature as may be useful in carrying out the policy of this act, including reference to book and page of any county record none

Signature of Owner Lettie M. Barnes

Date October 21, 1963

Three copies to be filed by the owner with the County Clerk and Recorder of the county in which the well is located.

Please answer all questions. If not applicable, so state, otherwise the form will be returned.

Original to the County Clerk and Recorder; duplicate to the State Engineer; Triplicate to the School of Mines and Quadruplicate for the Appropriator.

6536

G. File No. _____
DUPLICATE

T. 27 R. 4
County Chouteau
RECEIVED
JAN 7 1964

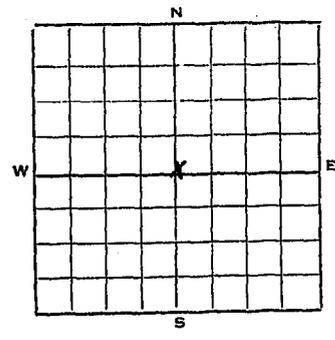
STATE OF MONTANA
ADMINISTRATOR OF GROUNDWATER CODE
OFFICE OF STATE ENGINEER

STATE ENGINEER

DECLARATION OF VESTED GROUNDWATER RIGHTS
(Under Chapter 237, Montana Session Laws, 1961)

1. A. M. Boggs, of Bozzy Montana
(Name of Appropriator) (Address) (Town)

County of Chouteau State of Montana
have appropriated groundwater according to the Montana laws in effect prior to January 1, 1962, as follows:



SW 1/4 NE 1/4 Sec. 7 T. 27 R. 4
Indicate point of appropriation and place of use, if possible. Each small square represents 10 acres.

2. The beneficial use on which the claim is based Stock water irrigation

3. Date or approximate date of earliest beneficial use; and how continuous the use has been
1953 Park time

4. The amount of groundwater claimed (in miner's inches or gallons per minute) 5 gal per minute

5. If used for irrigation, give the acreage and description of the lands to which water has been applied and name of the owner thereof

6. The means of withdrawing such water from the ground and the location of each well or other means of withdrawal
Shallow pump

7. The date of commencement and completion of the construction of the well, wells, or other works for withdrawal of groundwater
1953

8. The depth of water table Twenty eight ft.

9. So far as it may be available, the type, size and depth of each well or the general specifications of any other works for the withdrawal of groundwater
4 inch steel casing

10. The estimated amount of groundwater withdrawn each year Depends upon supply

11. The log of formations encountered in the drilling of each well if available

12. Such other information of a similar nature as may be useful in carrying out the policy of this act, including reference to book and page of any county record.

Signature of Owner A. M. Boggs
Date December 24 1961

Three copies to be filed by the owner with the County Clerk and Recorder of the county in which the well is located.

Please answer all questions. If not applicable, so state, otherwise the form will be returned.

Original to the County Clerk and Recorder; duplicate to the State Engineer; Triplicate to the School of Mines and Quadruplicate for the Appropriator.

26047

File No.

T. 27 R. 4 East

DUPLICATE

County Chouteau

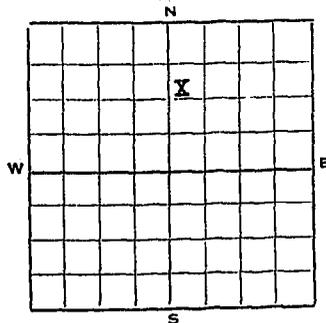
STATE OF MONTANA
ADMINISTRATOR OF GROUNDWATER CODE
OFFICE OF STATE ENGINEER

RECEIVED
JUL 25 1963

DECLARATION OF VESTED GROUNDWATER RIGHTS
(Under Chapter 237, Montana Session Laws, 1961)

1. Gordon Hurley, of Ledger, Montana
(Name of Appropriator) (Address) (Town)

County of Chouteau State of Montana
have appropriated groundwater according to the Montana laws in effect prior to January 1, 1962, as follows:



NW 1/4 NE 1/4 Sec. 22, T27N R. 4E

Indicate point of appropriation and place of use, if possible. Each small square represents 10 acres.

2. The beneficial use on which the claim is based
stock and domestic

3. Date or approximate date of earliest beneficial use; and how continuous the use has been
See Patent, 1913 - continuous use since dug in homestead days.

4. The amount of groundwater claimed (in miner's inches or gallons per minute)
200 miner's inches or 2 inch pipe continuous flow

5. If used for irrigation, give the acreage and description of the lands to which water has been applied and name of the owner thereof
inapplicable

6. The means of withdrawing such water from the ground and the location of each well or other means of withdrawal
2" pipe and gasoline pump

7. The date of commencement and completion of the construction of the well, wells, or other works for withdrawal of groundwater
See above date

8. The depth of water table
24 feet

9. So far as it may be available, the type, size and depth of each well or the general specifications of any other works for the withdrawal of groundwater
24 feet deep, jug shape, 24 inches at top, 36 inches at bottom, dug 6 feet wide, walled with flat rock

10. The estimated amount of groundwater withdrawn each year
200 miner's inches

11. The log of formations encountered in the drilling of each well if available
hand dug, no log kept

12. Such other information of a similar nature as may be useful in carrying out the policy of this act, including reference to book and page of any county record
None

Signature of Owner Gordon Hurley

Date June 19, 1963

Three copies to be filed by the owner with the County Clerk and Recorder of the county in which the well is located.

Please answer all questions. If not applicable, so state, otherwise the form will be returned.

Original to the County Clerk and Recorder; duplicate to the State Engineer; Triplicate to the School of Mines and Quadruplicate for the Appropriator.

Address: [illegible] 10 cases
 Office of use: if possible, [illegible]
 Request: [illegible]

1. The date of commencement and completion of the construction of the well shall be [illegible]
 2. The depth of water table [illegible]
 3. The depth of each well or other means of [illegible]
 4. The nature of [illegible]

11. The date of commencement and completion of the construction of the well shall be [illegible]

12. The depth of water table [illegible]

13. The estimated amount of [illegible]

14. Each other information of [illegible]

STATE OF MONTANA,
 COUNTY OF CHOUTEAU }
 JUL 24 1963
 Filed _____
 at 1:30 o'clock P. M.
 By _____ County Clerk
 _____ Deputy
 Fee \$ 2.00 Paid

345018

File No.

DUPLICATE

T. 27 R. 4 E

County Chouteau

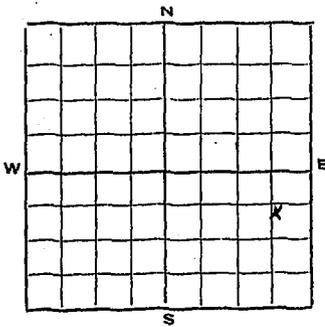
STATE OF MONTANA
ADMINISTRATOR OF GROUNDWATER CODE
OFFICE OF STATE ENGINEER

RECEIVED
JAN 7 1964

DECLARATION OF VESTED GROUNDWATER RIGHTS
(Under Chapter 237, Montana Session Laws, 1961)

1. Herbert R Kaur of Brady
(Name of Appropriator) (Address) (Town)

County of Chouteau State of Montana
have appropriated groundwater according to the Montana laws in effect prior to January 1, 1962, as follows:



NE 1/4 Sec. 29 T. 27 R. 4 E

Indicate point of appropriation and place of use, if possible. Each small square represents 10 acres.

2. The beneficial use on which the claim is based Stock water

3. Date or approximate date of earliest beneficial use; and how continuous the use has been Sept 1951
intermittent when reserves are dry

4. The amount of groundwater claimed (in miner's inches or gallons per minute) one gal per min

5. If used for irrigation, give the acreage and description of the lands to which water has been applied and name of the owner thereof None

6. The means of withdrawing such water from the ground and the location of each well or other means of withdrawal Portable
Gasoline pump

7. The date of commencement and completion of the construction of the well, wells, or other works for withdrawal of groundwater Sept 1951

8. The depth of water table 16 ft.

9. So far as it may be available, the type, size and depth of each well or the general specifications of any other works for the withdrawal of groundwater Dug well 4ft diam 18ft deep
concrete pipe casing

10. The estimated amount of groundwater withdrawn each year 20000 gal

11. The log of formations encountered in the drilling of each well if available None

12. Such other information of a similar nature as may be useful in carrying out the policy of this act, including reference to book and page of any county record None

Signature of Owner Herbert R Kaur

Date 30 Dec 1963

Three copies to be filed by the owner with the County Clerk and Recorder of the county in which the well is located.

Please answer all questions. If not applicable, so state, otherwise the form will be returned.

Original to the County Clerk and Recorder; duplicate to the State Engineer; Triplicate to the School of Mines and Quadruplicate for the Appropriator.

26235

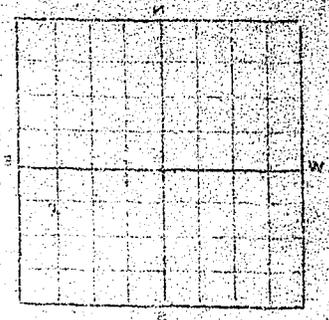
(Town)

(Address)

(Name of Applicant)

County of _____ State of _____
have appropriated groundwater according to the Montana law in effect prior to January 1, 1963, as follows:

1. The beneficial use on which the claim is based
2. Date on approximate date of earliest beneficial use; and how can it be shown the use has been
3. The amount of groundwater claimed (in miner's inches or gallons per minute)
4. If used for irrigation, the acreage and description of the lands to which water has been applied and name of the owner thereof
5. The means of withdrawing such water from the ground and the location of each well or other means of withdrawal



Indicate point of appropriation and place of use, if possible. Each small square represents 10 acres.

6. The date of commencement and completion of the construction of the well, water or other works for withdrawal of groundwater
7. The depth of water table
8. So far as it may be available, the type, size and depth of each well or the general specifications of any other works for the withdrawal of groundwater
9. The estimated amount of groundwater withdrawn from each well, and if available
10. The loss of potential energy in the drilling of each well, if available
11. Such other information of a similar nature as may be needed in carrying out the policy of this act, including

STATE OF MONTANA,
COUNTY OF CHOUTEAU.

Filed DEC 30 1963 19
at 3:50 o'clock P.

George W. Perry
County Clerk

By _____ Deputy

Witness my hand and the seal of the County of Chouteau, Montana, this _____ day of _____, 1963.

G. 4

File No.

DUPLICATE

T. 22 R. 4 E ²⁹
County Chouteau

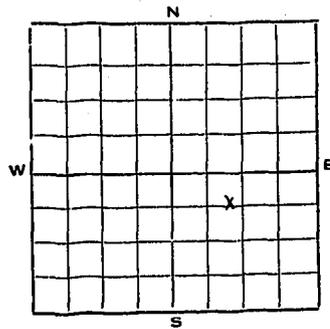
STATE OF MONTANA
ADMINISTRATOR OF GROUNDWATER CODE
OFFICE OF STATE ENGINEER

RECEIVED
JAN 7 1964

DECLARATION OF VESTED GROUNDWATER RIGHTS
(Under Chapter 237, Montana Session Laws, 1961)

1. Herbert R. Kaun of Brady
(Name of Appropriator) (Address) (Town)

County of Chouteau State of Montana
have appropriated groundwater according to the Montana laws in effect prior to January 1, 1962, as follows:



NW 1/4 SE Sec. 22 T. 22 R. 4 E

Indicate point of appropriation and place of use, if possible. Each small square represents 10 acres.

2. The beneficial use on which the claim is based stock water

3. Date or approximate date of earliest beneficial use; and how continuous the use has been 1914

4. The amount of groundwater claimed (in miner's inches or gallons per minute) 222 gal per min

5. If used for irrigation, give the acreage and description of the lands to which water has been applied and name of the owner thereof None

6. The means of withdrawing such water from the ground and the location of each well or other means of withdrawal Portable Gasoline pump

7. The date of commencement and completion of the construction of the well, wells, or other works for withdrawal of groundwater 1914

8. The depth of water table 12 ft

9. So far as it may be available, the type, size and depth of each well or the general specifications of any other works for the withdrawal of groundwater Dug well 3 ft diam 15 ft deep
Rock cribbing

10. The estimated amount of groundwater withdrawn each year 20,000 gal

11. The log of formations encountered in the drilling of each well if available None

12. Such other information of a similar nature as may be useful in carrying out the policy of this act, including reference to book and page of any county record None

Signature of Owner Herbert R. Kaun

Date 30 Dec 1963

Three copies to be filed by the owner with the County Clerk and Recorder of the county in which the well is located.

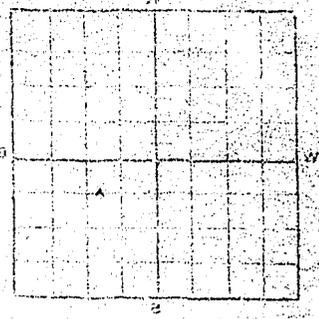
Please answer all questions. If not applicable, so state, otherwise the form will be returned.

Original to the County Clerk and Recorder; duplicate to the State Engineer; Triplicate to the School of Mines and Quadruplicate for the Appropriator.

26236

have appropriated groundwater according to the Montana law in effect prior to January 1, 1963, as follows:

2. The beneficial use on which the claim is based is _____
3. Date or approximate date of initial beneficial use, and the con-
tinuous use has been _____
4. The amount of groundwater claimed (in inches, feet or gallons
per minute) _____
5. If used for irrigation give the acreage and description of the lands
to which water has been applied and name of the owner thereof _____
6. The means of withdrawing such water from the ground and the loca-
tion of each well or other means of withdrawal _____



A. W. M. Sec. T. R.
Indicate point of appropriation and
place of use, if possible. Each small
square represents 10 acres.

7. The date of commencement and completion of the construction of the well, wells, or other works for with-
drawing of groundwater _____
8. The depth of water table _____
9. So far as it may be available, the type, size and depth of each well or the general specifications of any other
works for the withdrawal of groundwater _____
10. The estimated amount of groundwater withdrawn each year, and _____
11. The log of each well or other means of withdrawal, if available. How does it compare with the log of _____

The information furnished herein is true and correct to the best of my knowledge and belief, and I am not including
any other information which is not required by law.

#346910
STATE OF MONTANA
COUNTY OF CHOUTEAU
Filed DEC 30 1963
at 3:00 o'clock P.M.
George W. Harvey
County Clerk
By _____ Deputy.

Please return this fee to the County Clerk's Office, Chouteau County, Montana.

File No.

DUPLICATE

T. 27 R. 4

County Lincoln

RECEIVED
JAN 7 1964

STATE OF MONTANA
ADMINISTRATOR OF GROUNDWATER CODE
OFFICE OF STATE ENGINEER

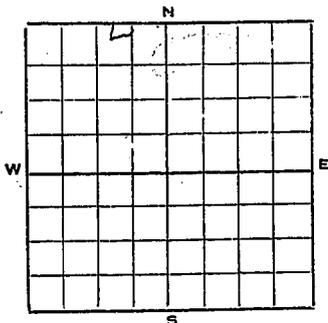
STATE ENGINEER

DECLARATION OF VESTED GROUNDWATER RIGHTS

(Under Chapter 237, Montana Session Laws, 1961)

1. ROBERT GOLLETON of BRADY MONT
(Name of Appropriator) (Address) (Town)

County of Chouteau State of Montana
have appropriated groundwater according to the Montana laws in effect prior to January 1, 1962, as follows:



NE 1/4 NW 1/4 Sec. 29, T. 27 R. 4

Indicate point of appropriation and place of use, if possible. Each small square represents 10 acres.

2. The beneficial use on which the claim is based irrigation

3. Date or approximate date of earliest beneficial use; and how continuous the use has been Oct 31 - 1963
every day

4. The amount of groundwater claimed (in miner's inches or gallons per minute) 1000 gal per day

5. If used for irrigation, give the acreage and description of the lands to which water has been applied and name of the owner thereof

6. The means of withdrawing such water from the ground and the location of each well or other means of withdrawal jet pump

7. The date of commencement and completion of the construction of the well, wells, or other works for withdrawal of groundwater Oct 1 finished Oct 31

8. The depth of water table 2-3 ft

9. So far as it may be available, the type, size and depth of each well or the general specifications of any other works for the withdrawal of groundwater 4 ft Galvanized casing 2-2 ft

10. The estimated amount of groundwater withdrawn each year 200,000

11. The log of formations encountered in the drilling of each well if available

12. Such other information of a similar nature as may be useful in carrying out the policy of this act, including reference to book and page of any county record none

Signature of Owner Emma S. Palmer for Robert Golleton

Date 2/30/1963

Three copies to be filed by the owner with the County Clerk and Recorder of the county in which the well is located.

Please answer all questions. If not applicable, so state, otherwise the form will be returned.

Original to the County Clerk and Recorder; duplicate to the State Engineer; Triplicate to the School of Mines and Quadruplicate for the Appropriator.

26185

Gen. 4

File No.

DUPLICATE

T. 20 R. 4E 32

County Chouteau

STATE OF MONTANA
ADMINISTRATOR OF GROUNDWATER CODE
OFFICE OF STATE ENGINEER

RECEIVED
JAN 7 1964

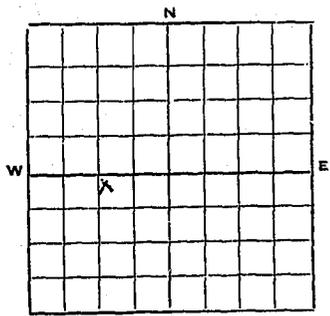
DECLARATION OF VESTED GROUNDWATER RIGHTS

(Under Chapter 237, Montana Session Laws, 1961)

STATE ENGINEER

1. Herbert R. Kaun of Brady
(Name of Appropriator) (Address) (Town)

County of Chouteau State of Montana
have appropriated groundwater according to the Montana laws in effect prior to January 1, 1962, as follows:



NE SW S
N.W. 1/4 Sec. 32 T. 20 R. 4E

Indicate point of appropriation and place of use, if possible. Each small square represents 10 acres.

2. The beneficial use on which the claim is based Stock water

3. Date or approximate date of earliest beneficial use; and how continuous the use has been Feb 1929

4. The amount of groundwater claimed (in miner's inches or gallons per minute) one gal per min

5. If used for irrigation, give the acreage and description of the lands to which water has been applied and name of the owner thereof None

6. The means of withdrawing such water from the ground and the location of each well or other means of withdrawal Electric pump

7. The date of commencement and completion of the construction of the well, wells, or other works for withdrawal of groundwater Feb 1929

8. The depth of water table 29 ft

9. So far as it may be available, the type, size and depth of each well or the general specifications of any other works for the withdrawal of groundwater Dug well 4 ft diam 32 ft deep
Rock cribbing

10. The estimated amount of groundwater withdrawn each year 120,000 gal

11. The log of formations encountered in the drilling of each well if available None

12. Such other information of a similar nature as may be useful in carrying out the policy of this act, including reference to book and page of any county record None

Signature of Owner Herbert R. Kaun

Date 30 Dec 1963

Three copies to be filed by the owner with the County Clerk and Recorder of the county in which the well is located.

Please answer all questions. If not applicable, so state, otherwise the form will be returned.

Original to the County Clerk and Recorder; duplicate to the State Engineer; Triplicate to the School of Mines and Quadruplicate for the Appropriator.

26237


(Town)

(Address)

(Name of Appropriator)

County of Chouteau State of Montana
I have appropriated groundwater according to the Montana laws in effect prior to January 1, 1973, as follows:

1. The beneficial use on which the claim is based
2. Date of approximate date of earliest beneficial use, and how known this use has been
3. The amount of groundwater claimed (in terms of inches or feet per minute)
4. If used for irrigation, give the acreage and description of the lands to which water has been applied and name of the owner thereof
5. The means of withdrawing such water from the ground and the location of each well or other means of withdrawal
6. The date of commencement and completion of the construction of the well, wells or other works for withdrawal of groundwater
7. The depth of water table
8. So far as it may be available, the type, size and depth of each well or the general specifications of any other works for the withdrawal of groundwater
9. The estimated amount of groundwater withdrawn each year
10. The log of formation encountered in the drilling of each well if available
11. Such other information of a similar nature as may be needed in carrying out the policy of this act, including reference to any county record



Indicate point of appropriation and place of use, if possible. Each small square represents 10 acres.

12. Such other information of a similar nature as may be needed in carrying out the policy of this act, including reference to any county record

#346711
STATE OF MONTANA
COUNTY OF CHOUTEAU

Filed DEC 30 1963 at 3:00 o'clock PM

By [Signature] County Clerk

My [Signature] Deputy

Witness my hand and the seal of the County of Chouteau, Montana, this 30th day of December, 1963.

File No.

T. 27N R. 5E

DUPLICATE

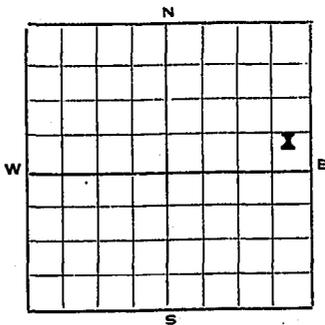
County Chouteau

STATE OF MONTANA
ADMINISTRATOR OF GROUNDWATER CODE
OFFICE OF STATE ENGINEER

DECLARATION OF VESTED GROUNDWATER RIGHTS
(Under Chapter 237, Montana Session Laws, 1961)

1. Bar ZF Ranch, Inc. of Carter of
(Name of Appropriator) (Address) (Town)

County of Chouteau State of Montana
have appropriated groundwater according to the Montana laws in effect prior to January 1, 1962, as follows:



SE 1/4 NE Sec. 6 T27N R5E
Indicate point of appropriation and place of use, if possible. Each small square represents 10 acres.

2. The beneficial use on which the claim is based
Stock Water

3. Date or approximate date of earliest beneficial use; and how continuous the use has been
July 30, 1949 intermittent use.

4. The amount of groundwater claimed (in miner's inches or gallons per minute)
20 gallons per min.

5. If used for irrigation, give the acreage and description of the lands to which water has been applied and name of the owner thereof
not used for irrigation.

6. The means of withdrawing such water from the ground and the location of each well or other means of withdrawal
Gas engine driven pump.

7. The date of commencement and completion of the construction of the well, wells, or other works for withdrawal of groundwater
Started July 20, 1949 and completed July 30, 1949

8. The depth of water table
200 feet

9. So far as it may be available, the type, size and depth of each well or the general specifications of any other works for the withdrawal of groundwater
A Four inch casing set at 200 feet.

10. The estimated amount of groundwater withdrawn each year
100,000 gallons

11. The log of formations encountered in the drilling of each well if available
Colorado Shale encountered at 199 feet.

12. Such other information of a similar nature as may be useful in carrying out the policy of this act, including reference to book and page of any county record
none other.

Signature of Owner Bar ZF Ranch, Inc. R.P. Lohr
Pres.
Date Dec. 11, 1963

Three copies to be filed by the owner with the County Clerk and Recorder of the county in which the well is located.

Please answer all questions. If not applicable, so state, otherwise the form will be returned.

Original to the County Clerk and Recorder; duplicate to the State Engineer; Triplicate to the School of Mines and Quadruplicate for the Appropriator.

and Commission for the Application

Original to the County Clerk and three for application to the

Please submit all applications of not applicants to state

passed.

Three copies to be filed to the court with the County Clerk

Registration One

346307

STATE OF MONTANA
COUNTY OF CHOUTEAU
DEC 1 1963

3:30 P. M.
George W. Hamer
County Clerk

2.00 Paid

Reference to face and back of not certain record
15. Non other indication of a similar nature as and in order to be ready in court and on the subject of the not proceeding

11. The fact of proceedings concerning in the subject of each well if applicable

10. The estimated amount of bond required to be paid in the subject of each well if applicable

works for the replacement of groundwater
of water as it may be available the physical and geological conditions of each well on the ground surface and in the ground

8. The depth of water table
9. The date of construction and completion of the construction of the well wells on other wells on the app-

estimate (reference to notes
lines of use if applicable. Each entry
indicates point of observation and

See Note See V. LEAN HER

2. If need for indication give the source and description of the source

1. The amount of groundwater obtained in basin

File No.

T. 27N R. 5E

DUPLICATE

County Chouteau

STATE OF MONTANA
ADMINISTRATOR OF GROUNDWATER CODE
OFFICE OF STATE ENGINEER

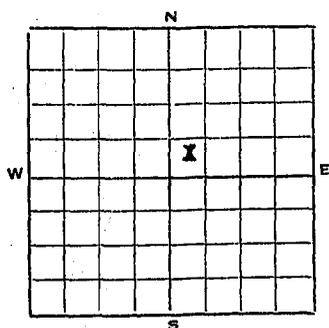
DECLARATION OF VESTED GROUNDWATER RIGHTS

(Under Chapter 237, Montana Session Laws, 1961)

1. Bar ZF Ranch, Inc. of Carter
(Name of Appropriator) (Address) (Town)

County of Chouteau State of Montana

have appropriated groundwater according to the Montana laws in effect prior to January 1, 1962, as follows:



SW 1/4 NE Sec. 17 T. 27N R. 5E

Indicate point of appropriation and place of use, if possible. Each small square represents 10 acres.

2. The beneficial use on which the claim is based
Stock Water

3. Date or approximate date of earliest beneficial use; and how continuous the use has been
Sept. 20, 1957
Continuous use.

4. The amount of groundwater claimed (in miner's inches or gallons per minute)
40 gallons per minute.

5. If used for irrigation, give the acreage and description of the lands to which water has been applied and name of the owner thereof
not used for irrigation.

6. The means of withdrawing such water from the ground and the location of each well or other means of withdrawal
Gas engine driven pump.

7. The date of commencement and completion of the construction of the well, wells, or other works for withdrawal of groundwater
Sept. 15, 1957 and completed Sept. 20, 1957.

8. The depth of water table
24 feet.

9. So far as it may be available, the type, size and depth of each well or the general specifications of any other works for the withdrawal of groundwater
Five Foot casing set at 24 feet.

10. The estimated amount of groundwater withdrawn each year
300,000 gallons

11. The log of formations encountered in the drilling of each well if available
none available.

12. Such other information of a similar nature as may be useful in carrying out the policy of this act, including reference to book and page of any county record.
none other.

Signature of Owner Bar ZF Ranch, Inc. P. C. Lohr

Pres. Date Dec. 11, 1963

Three copies to be filed by the owner with the County Clerk and Recorder of the county in which the well is located.

Please answer all questions. If not applicable, so state, otherwise the form will be returned.

Original to the County Clerk and Recorder; duplicate to the State Engineer; Triplicate to the School of Mines and Quadruplicate for the Appropriator.

8834

adverse interests 10 acres
 place of use, if possible. Each unit
 adjacent to the subdivision and

1. The date of commencement and completion of the construction of the well.
 2. The name of the person or persons who own the well.
 3. The name of the person or persons who are to be benefited by the well.
 4. The name of the person or persons who are to be benefited by the well.

5. The date of commencement and completion of the construction of the well.

6. The name of the person or persons who own the well.

7. The name of the person or persons who are to be benefited by the well.

8. The name of the person or persons who are to be benefited by the well.

9. The name of the person or persons who are to be benefited by the well.

10. The name of the person or persons who are to be benefited by the well.

STATE OF MONTANA,)
 COUNTY OF CHOUTEAU,) ss.
 Filed: DEC 11 1963 at _____
 o'clock P. M.
George W. Hawley
 County Clerk
James M. Harris
 Deputy

346306

2.00 Paid

GW 3

File No.

T 27N R 5E

DUPLICATE

County Chouteau

STATE OF MONTANA
ADMINISTRATOR OF GROUNDWATER CODE
OFFICE OF STATE ENGINEER

NOTICE OF COMPLETION OF GROUNDWATER APPROPRIATION WITHOUT WELL

(Under Chapter 237 Montana Session Laws, 1961)

Date of Appropriation of Groundwater Oct. 22, 1946

Owner Bar Z F Ranch, Inc.

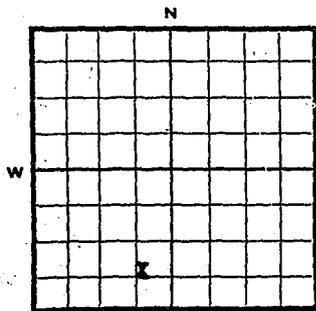
Address Carters, Montana

Contractor (if any) none

Address of Contractor none

Date Started 10-22-46 Date Completed 10-22-46

Describe means of obtaining groundwater without a well "as by sub-irrigation and other natural processes". Include depth to water when applicable. Flowing Spring



Sec. 14 SW Sec. 17 T27N R. 5E

Indicate point of appropriation and place of use, if possible.

Quantity of water developed and used with explanation of method used to measure or estimate such amount. If use is intermittent estimate approximate lengths of periods of use

Intermittent use for watering 150 head of cattle.

Signature of Owner Bar Z F Ranch, Inc. P.C. Loh

Date Dec. 12, 1963

This form to be prepared by contractor (if any), otherwise by the owner.


Three copies of this notice are to be filed with the County Clerk and Recorder of the county in which the works are located.

Please answer all questions. If not applicable, so state, otherwise the form will be returned.

Original to the County Clerk and Recorder; duplicate to the State Engineer; Triplicate to the School of Mines and Quadruplicate for the Appropriator.

8832

... of the ...
... of the ...
... of the ...



... of the ...
... of the ...

... of the ...
... of the ...

... of the ...
... of the ...

... of the ...

... of the ...

... of the ...
... of the ...

... of the ...
... of the ...

346305

STATE OF MONTANA }
COUNTY OF CHOUTEAU }

Filed DEC 11 1963 10
at 3:30 o'clock P. M.
By George W. Hamer County Clerk
By James M. Hamer Deputy
\$ 2.00 Paid

GW 3

File No.

T 27N R 5E

DUPLICATE

County Chouteau

STATE OF MONTANA
ADMINISTRATOR OF GROUNDWATER CODE

RECEIVED
JAN 7 1964

OFFICE OF STATE ENGINEER

STATE ENGINEER

NOTICE OF COMPLETION OF GROUNDWATER APPROPRIATION WITHOUT WELL

(Under Chapter 237 Montana Session Laws, 1961)

Date of Appropriation of Groundwater

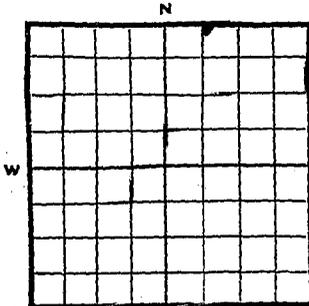
Owner C. Q. Ames

Address Fort Benton, Mont.

Contractor (if any) None

Address of Contractor None

Date Started 1963 Date Completed 1963



NE 1/4, NW 1/4, NE 1/4 Sec 20 T27N R5E

Indicate point of appropriation and place of use, if possible.

Describe means of obtaining groundwater without a well "as by sub-irrigation and other natural processes". Include depth to water when applicable. Water rises from

cracks in shale rock, 2 feet below ground level. Rises to ground level and flows.

Quantity of water developed and used with explanation of method used to measure or estimate such amount. If use is intermittent estimate approximate lengths of periods of use. Water

is used mainly in the summer months. Approximate flow 2000 gal per day pumped into tank of known capacity.

Signature of Owner C. Q. Ames, by John Ames

Date 12/26/63


This form to be prepared by contractor (if any), otherwise by the owner.

Three copies of this notice are to be filed with the County Clerk and Recorder of the county in which the works are located.

Please answer all questions. If not applicable, so state, otherwise the form will be returned.

Original to the County Clerk and Recorder; duplicate to the State Engineer; Triplicate to the School of Mines and Quadruplicate for the Appropriator.

Plan of the division of the land
Owner
Address
Contractor (if any)
Address of Contractor
This State of Montana



that the means of dividing generally within each of the
subdivisions and that certain parcels of land shall be
retained as public land.

(Notice of what is being done and with explanation of
the need to measure or estimate such amount if not in
fact estimate appropriate range of period of the
contractor's estimate.)
Date
Signature of Contractor

Section 27-1-1
Notice of the
indicate point of
the place to be

This form to be prepared by contractor (if any), otherwise by the owner.
Three copies of this notice are to be filed with the County Clerk and Recorder of the county in
which the work is located.
If not applicable, so state otherwise the form will be returned.

346698

STATE OF MONTANA
COUNTY OF CHOUTEAU

Filed DEC 26 1963

at 3:00 o'clock P.M.

George W. Harvey
County Clerk

By _____ Deputy

Fee \$ 2.00 Paid

File No.

T. 27 R. 5 23

DUPLICATE

County

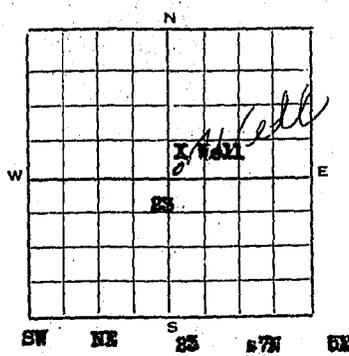
STATE OF MONTANA
ADMINISTRATOR OF GROUNDWATER CODE
OFFICE OF STATE ENGINEER

Chouteau
RECEIVED
DEC 18 1963
STATE ENGINEER

DECLARATION OF VESTED GROUNDWATER RIGHTS
(Under Chapter 237, Montana Session Laws, 1961)

1. Glenn & Barbara Witt of Carter, Montana
(Name of Appropriator) (Address) (Town)

County of Chouteau State of Montana
have appropriated groundwater according to the Montana laws in effect prior to January 1, 1962, as follows:



1/4 Sec. T. R.

Indicate point of appropriation and place of use, if possible. Each small square represents 10 acres.

2. The beneficial use on which the claim is based Livestock Water.

3. Date or approximate date of earliest beneficial use; and how continuous the use has been continuous.

4. The amount of groundwater claimed (in miner's inches or gallons per minute) 20 gallons per min.

5. If used for irrigation, give the acreage and description of the lands to which water has been applied and name of the owner thereof not used for irrigation

6. The means of withdrawing such water from the ground and the location of each well or other means of withdrawal gas engine water pump.

7. The date of commencement and completion of the construction of the well, wells, or other works for withdrawal of groundwater Sept. 1955

8. The depth of water table 150 feet

9. So far as it may be available, the type, size and depth of each well or the general specifications of any other works for the withdrawal of groundwater not available

10. The estimated amount of groundwater withdrawn each year 50,000 gallons

11. The log of formations encountered in the drilling of each well if available not available

12. Such other information of a similar nature as may be useful in carrying out the policy of this act, including reference to book and page of any county record unknown

Signature of Owner Glenn & Barbara Witt

Date Dec. 17, 1963

Three copies to be filed by the owner with the County Clerk and Recorder of the county in which the well is located.

Please answer all questions. If not applicable, so state, otherwise the form will be returned.

Original to the County Clerk and Recorder; duplicate to the State Engineer; Triplicate to the School of Mines and Quadruplicate for the Appropriator.

10007

G. 4

File No.

T. 27 R. 5E 720

DUPLICATE

Chouteau County RECEIVED DEC 18 1963


STATE OF MONTANA
ADMINISTRATOR OF GROUNDWATER CODE
OFFICE OF STATE ENGINEER

STATE ENGINEER

DECLARATION OF VESTED GROUNDWATER RIGHTS
(Under Chapter 237, Montana Session Laws, 1961)

1. Glenn & Barbara Witt of Carter, Montana
(Name of Appropriator) (Address) (Town)

County of Chouteau State of Montana
have appropriated groundwater according to the Montana laws in effect prior to January 1, 1962, as follows:



9.4 1/4 Sec. 26 T. 27 R. 5E
Indicate point of appropriation and place of use, if possible. Each small square represents 10 acres.

2. The beneficial use on which the claim is based
Watering livestock.

3. Date or approximate date of earliest beneficial use; and how continuous the use has been
used continuous.

4. The amount of groundwater claimed (in miner's inches or gallons per minute)
30 gallons per min.

5. If used for irrigation, give the acreage and description of the lands to which water has been applied and name of the owner thereof
not used for irrigation.

6. The means of withdrawing such water from the ground and the location of each well or other means of withdrawal
Electric motor on water pump.

7. The date of commencement and completion of the construction of the well, wells, or other works for withdrawal of groundwater
Nov. 1955 pump was installed but well was located many years ago.

8. The depth of water table
20 feet.

9. So far as it may be available, the type, size and depth of each well or the general specifications of any other works for the withdrawal of groundwater
25 feet deep.

10. The estimated amount of groundwater withdrawn each year
100,000 gallons.

11. The log of formations encountered in the drilling of each well if available
not available

12. Such other information of a similar nature as may be useful in carrying out the policy of this act, including reference to book and page of any county record.
not available.

Signature of Owner, Glenn Witt + Barbara Witt
Date, Dec. 17, 1963

Three copies to be filed by the owner with the County Clerk and Recorder of the county in which the well is located.

Please answer all questions. If not applicable, so state, otherwise the form will be returned.
Original to the County Clerk and Recorder; duplicate to the State Engineer; Triplicate to the School of Mines and Quadruplicate for the Appropriator.

10006

File No.

DUPLICATE

T. 27 R. 5 E 26
County Chouteau

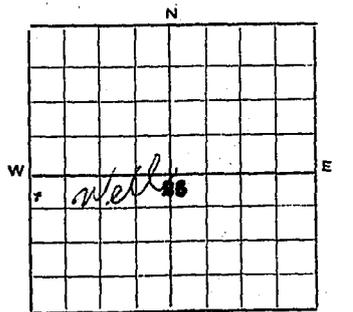
STATE OF MONTANA
ADMINISTRATOR OF GROUNDWATER CODE
OFFICE OF STATE ENGINEER

RECEIVED
DEC 18 1963
STATE ENGINEER

DECLARATION OF VESTED GROUNDWATER RIGHTS
(Under Chapter 237, Montana Session Laws, 1961)

1. Glenn & Barbara Witt, of Carter, Montana
(Name of Appropriator) (Address) (Town)

County of Chouteau State of Montana
have appropriated groundwater according to the Montana laws in effect prior to January 1, 1962, as follows:



NW SW 26 SE
1/4 Sec. T. R.

Indicate point of appropriation and place of use, if possible. Each small square represents 10 acres.

2. The beneficial use on which the claim is based
Livestock water.

3. Date or approximate date of earliest beneficial use; and how continuous the use has been
continuous.

4. The amount of groundwater claimed (in miner's inches or gallons per minute)
20 gal. per min.

5. If used for irrigation, give the acreage and description of the lands to which water has been applied and name of the owner thereof
not used for irrigation.

6. The means of withdrawing such water from the ground and the location of each well or other means of withdrawal
Electric pump.

7. The date of commencement and completion of the construction of the well, wells, or other works for withdrawal of groundwater
Nov. 1955. to Nov. 20, 1955.

8. The depth of water table
150 feet

9. So far as it may be available, the type, size and depth of each well or the general specifications of any other works for the withdrawal of groundwater
6 inch casing to 180 feet.

10. The estimated amount of groundwater withdrawn each year
30,000 gal.

11. The log of formations encountered in the drilling of each well if available
not available.

12. Such other information of a similar nature as may be useful in carrying out the policy of this act, including reference to book and page of any county record
unknown.

Signature of Owner Glenn H. Witt + Barbara Witt

Date Dec. 17, 1963

Three copies to be filed by the owner with the County Clerk and Recorder of the county in which the well is located.

Please answer all questions. If not applicable, so state, otherwise the form will be returned.

Original to the County Clerk and Recorder; duplicate to the State Engineer; Triplicate to the School of Mines and Quadruplicate for the Appropriator.

10008

1. The date of commission to state was
 2. The date of appointment to law
 3. The date of appointment to
 4. The date of appointment to
 5. The date of appointment to

6. The date of appointment to
 7. The date of appointment to
 8. The date of appointment to
 9. The date of appointment to
 10. The date of appointment to

11. The date of appointment to
 12. The date of appointment to
 13. The date of appointment to
 14. The date of appointment to
 15. The date of appointment to

16. The date of appointment to
 17. The date of appointment to
 18. The date of appointment to
 19. The date of appointment to
 20. The date of appointment to

21. The date of appointment to
 22. The date of appointment to
 23. The date of appointment to
 24. The date of appointment to
 25. The date of appointment to

346416

STATE OF MISSISSIPPI
 COUNTY OF CHOCTEAU

DEC 17 1963

1:30 P. M.

George W. Hassey
 County Clerk

James M. Hays
 Deputy

2.00

Paid

GW 3

File No. _____

DURHAM

T 27 R 5 E

County Choteau

STATE OF MONTANA
ADMINISTRATOR OF GROUNDWATER CODE
OFFICE OF STATE ENGINEER

RECEIVED
DEC 18 1963
STATE ENGINEER

NOTICE OF COMPLETION OF GROUNDWATER APPROPRIATION WITHOUT WELL

(Under Chapter 237 Montana Session Laws, 1961)

Date of Appropriation of Groundwater Nov. 1, 1957


Owner Glenn & Barbara Witt

Address Carter, Montana

Contractor (if any) none

Address of Contractor none

Date Started flowing spring Date Completed _____



Describe means of obtaining groundwater without a well "as by sub-irrigation and other natural processes". Include depth to water when applicable. flowing spring

SE 1/4 Sec. 2, T. 27 N. R. 5 E

Indicate point of appropriation and place of use, if possible.

Quantity of water developed and used with explanation of method used to measure or estimate such amount. If use is intermittent estimate approximate lengths of periods of use
This spring is used the year around.

Signature of Owner Glenn R. Witt + Barbara Witt

Date Dec. 17, 1963

This form to be prepared by contractor (if any), otherwise by the owner.

Three copies of this notice are to be filed with the County Clerk and Recorder of the county in which the works are located.

Please answer all questions. If not applicable, so state, otherwise the form will be returned.

Original to the County Clerk and Recorder; duplicate to the State Engineer; Triplicate to the School of Mines and Quadruplicate for the Appropriator.

10004

File
DUPLICATE

27 N R 5 E 30
County Chouteau

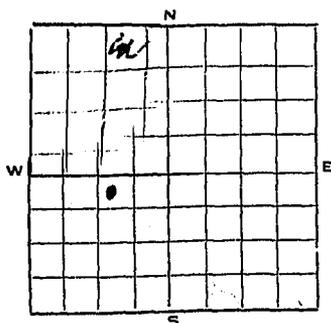
STATE OF MONTANA
ADMINISTRATOR OF GROUNDWATER CODE
OFFICE OF STATE ENGINEER

DECLARATION OF VESTED GROUNDWATER RIGHTS
(Under Chapter 237, Montana Session Laws, 1961)

1. C. A. Ames, of Fort Benton, Mont.
(Name of Appropriator) (Address) (Town)

County of Chouteau State of Mont.

have appropriated groundwater according to the Montana laws in effect prior to January 1, 1962, as follows:



NW 1/4 NE 1/4 SW 1/4 Sec. 30 T27N R5 E

Indicate point of appropriation and place of use, if possible. Each small square represents 10 acres.

2. The beneficial use on which the claim is based Livestock water.

3. Date or approximate date of earliest beneficial use; and how continuous the use has been 1921

4. The amount of groundwater claimed (in miner's inches or gallons per minute) 3.5 per min.

5. If used for irrigation, give the acreage and description of the lands to which water has been applied and name of the owner thereof

not applicable

6. The means of withdrawing such water from the ground and the location of each well or other means of withdrawal

Centrifugal pump

7. The date of commencement and completion of the construction of the well, wells, or other works for withdrawal of groundwater 1921

8. The depth of water table 8 ft.

9. So far as it may be available, the type, size and depth of each well or the general specifications of any other works for the withdrawal of groundwater 8 ft square & 8 ft deep

10. The estimated amount of groundwater withdrawn each year 500,000 gal.

11. The log of formations encountered in the drilling of each well if available

not applicable

12. Such other information of a similar nature as may be useful in carrying out the policy of this act, including reference to book and page of any county record.

none

Signature of Owner C. A. Ames by John Ames

Date 12/26/63

Three copies to be filed by the owner with the County Clerk and Recorder of the county in which the well is located.

Please answer all questions. If not applicable, so state, otherwise the form will be returned.

Original to the County Clerk and Recorder; duplicate to the State Engineer; Triplicate to the School of Mines and Quadruplicate for the Appropriator.

GW #

File #

DUPLICATE

T. 27N R. Chouteau

County

STATE OF MONTANA
ADMINISTRATOR OF GROUNDWATER CODE
OFFICE OF STATE ENGINEER

RECEIVED
DEC 14 1963
STATE ENGINEER

NOTICE OF COMPLETION OF GROUNDWATER APPROPRIATION WITHOUT WELL

(Under Chapter 237 Montana Session Laws, 1961)

Date of Appropriation of Groundwater Nov. 1, 1948

Owner Glenn & Barbara Witt

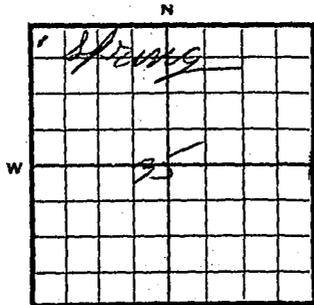
Address Carter, Montana

Contractor (if any) none

Address of Contractor none

Date Started flowing spring Date Completed

Describe means of obtaining groundwater without a well "as by sub-irrigation and other natural processes". Include depth to water when applicable. flowing spring



NE 1/4 Sec. 55, T. 27N, R. 5E
Indicate point of appropriation and place of use, if possible.

Quantity of water developed and used with explanation of method used to measure or estimate such amount. If use is intermittent estimate approximate lengths of periods of use

We use this spring the year around.

Signature of Owner Glenn Witt, Barbara Witt

Date Dec. 17, 1963

This form to be prepared by contractor (if any), otherwise by the owner.
Three copies of this notice are to be filed with the County Clerk and Recorder of the county in which the works are located.
Please answer all questions. If not applicable, so, otherwise the form will be returned.
Original to the County Clerk and Recorder; duplicate to the State Engineer; Triplicate to the School of Mines and Quadruplicate for the Appropriator.

10003

GW 3

File No.

T. 27 R. 6

DUPLICATE

County Chouteau

STATE OF MONTANA
ADMINISTRATOR OF GROUNDWATER CODE
OFFICE OF STATE ENGINEER

RECEIVED
JAN 7 1964

STATE ENGINEER

NOTICE OF COMPLETION OF GROUNDWATER APPROPRIATION WITHOUT WELL

(Under Chapter 237 Montana Session Laws, 1961)

Date of Appropriation of Groundwater 1907

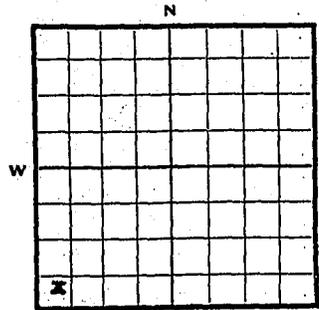
Owner Adam Johnstone

Address Fort Benton, Montana

Contractor (if any) none

Address of Contractor none

Date Started 1907 Date Completed 1907



Describe means of obtaining groundwater without a well "as by sub-irrigation and other natural processes". Include depth to water when applicable. spring, groundlevel

SW $\frac{1}{4}$ SW $\frac{1}{4}$ Sec. 3 T. 27N R. 6E

Indicate point of appropriation and place of use, if possible.

Quantity of water developed and used with explanation of method used to measure or estimate such amount. If use is intermittent estimate approximate lengths of periods of use
4,000 gallons per day, continuous

Signature of Owner Adam Johnstone

Date December 19, 1963

This form to be prepared by contractor (if any), otherwise by the owner.

Three copies of this notice are to be filed with the County Clerk and Recorder of the county in which the works are located.

Please answer all questions. If not applicable, so state, otherwise the form will be returned.

Original to the County Clerk and Recorder; duplicate to the State Engineer; Triplicate to the School of Mines and Quadruplicate for the Appropriator.

25963-

File No.

T. 27N R. 6E

DUPLICATE

County Chouteau

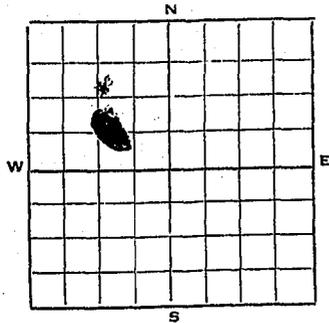
STATE OF MONTANA
ADMINISTRATOR OF GROUNDWATER CODE
OFFICE OF STATE ENGINEER

RECEIVED
JAN 30 1964

DECLARATION OF VESTED GROUNDWATER RIGHTS ENGINEER
(Under Chapter 237, Montana Session Laws, 1961)

1. Morris B. Stewart of Box 1108 Fort Benton
(Name of Appropriator) (Address) (Town)

County of Chouteau State of Montana
have appropriated groundwater according to the Montana laws in effect prior to January 1, 1962, as follows:



NE 1/4 NW 1/4 Sec. 5 T. 27N R. 6E

Indicate point of appropriation and place of use, if possible. Each small square represents 10 acres.

2. The beneficial use on which the claim is based

Stock water

3. Date or approximate date of earliest beneficial use; and how continuous the use has been

1919

4. The amount of groundwater claimed (in miner's inches or gallons per minute)

5 gallons per minute

5. If used for irrigation, give the acreage and description of the lands to which water has been applied and name of the owner thereof

6. The means of withdrawing such water from the ground and the location of each well or other means of withdrawal

Pump

7. The date of commencement and completion of the construction of the well, wells, or other works for withdrawal of groundwater

Hand dug in 1919. Cleaned out and tiled in 1952.

8. The depth of water table

12 feet.

9. So far as it may be available, the type, size and depth of each well or the general specifications of any other works for the withdrawal of groundwater

One well 12 feet deep and tiled with tile 4 feet in diameter. The water rises 4 feet in the tile.

10. The estimated amount of groundwater withdrawn each year

No record kept.

11. The log of formations encountered in the drilling of each well if available

Clay down to quicksand and gravel.

12. Such other information of a similar nature as may be useful in carrying out the policy of this act, including reference to book and page of any county record

None.

Signature of Owner Morris B. Stewart

Date January 29, 1964

Three copies to be filed by the owner with the County Clerk and Recorder of the county in which the well is located.

Please answer all questions. If not applicable, so state, otherwise the form will be returned.

Original to the County Clerk and Recorder; duplicate to the State Engineer; Triplicate to the School of Mines and Quadruplicate for the Appropriator.

34747

GW 4

File No.

DUPLICATE

T. 27 R. 6

County Chouteau

RECEIVED
JAN 7 1964

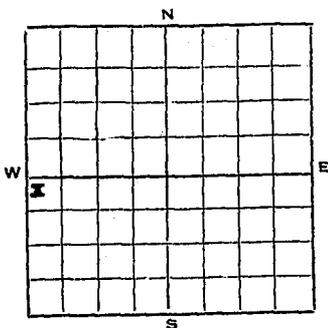
STATE OF MONTANA
ADMINISTRATOR OF GROUNDWATER CODE
OFFICE OF STATE ENGINEER

STATE ENGINEER

DECLARATION OF VESTED GROUNDWATER RIGHTS
(Under Chapter 237, Montana Session Laws, 1961)

1. Adam Johnstone of Fort Benton
(Name of Appropriator) (Address) (Town)

County of Chouteau State of Montana
have appropriated groundwater according to the Montana laws in effect prior to January 1, 1962, as follows:



NW 1/4 Sec. 10 T. 27 N. R. 6 E

Indicate point of appropriation and place of use, if possible. Each small square represents 10 acres.

2. The beneficial use on which the claim is based Domestic, and garden use, also stock water

3. Date or approximate date of earliest beneficial use; and how continuous the use has been May 1947, continuous to date

4. The amount of groundwater claimed: (in miner's inches or gallons per minute) 400 to 500 gallons a day

5. If used for irrigation, give the acreage and description of the lands to which water has been applied and name of the owner thereof Farm Yard, Trass Adam Johnstone

6. The means of withdrawing such water from the ground and the location of each well or other means of withdrawal Artesian Well NW corner NW 1/4 Sec. 10, T. 27 N, R. 6 E, NW and Deep well pump

7. The date of commencement and completion of the construction of the well, wells, or other works for withdrawal of groundwater May 1947

8. The depth of water table SHOWN Flow but necessary to pump for adequate supply

9. So far as it may be available, the type, size and depth of each well or the general specifications of any other works for the withdrawal of groundwater 92 feet deep 8" pipe with deep well pump

10. The estimated amount of groundwater withdrawn each year 146,000

11. The log of formations encountered in the drilling of each well if available Not available

12. Such other information of a similar nature as may be useful in carrying out the policy of this act, including reference to book and page of any county record None

Signature of Owner Adam Johnstone
Date December 19, 1963

Three copies to be filed by the owner with the County Clerk and Recorder of the county in which the well is located.

Please answer all questions. If not applicable, so state, otherwise the form will be returned.

Original to the County Clerk and Recorder; duplicate to the State Engineer; Triplicate to the School of Mines and Quadruplicate for the Appropriator.

25964

...to the ... of the ...

...the ... of the ...

...the amount of ...


...the ... of the ...

...the depth of water table ...

...the ... of the ...

...the ... of the ...

...the ... of the ...



...the point of application and ...

...the state of commencement and completion of the ...

...the depth of water table ...

...the ... of the ...

...the ... of the ...

STATE OF MONTANA
COUNTY OF CHouteau

Filed DEC 23 1963 at 2:00 o'clock
[Signature]
County Clerk

...the ... of the ...

File No.

T. 27 R. 6

DUPLICATE

County Chouteau

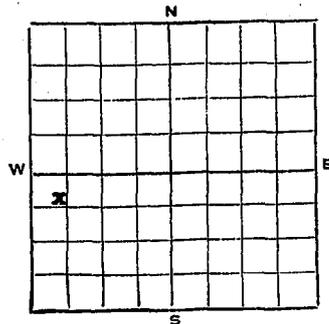
STATE OF MONTANA
ADMINISTRATOR OF GROUNDWATER CODE
OFFICE OF STATE ENGINEER

RECEIVED
OCT 31 1968

DECLARATION OF VESTED GROUNDWATER RIGHTS
(Under Chapter 237, Montana Session Laws, 1961)

I, Leland W. Overholser and Doris E. Overholser Fort Benton,
(Name of Appropriator) (Address) (Town)

County of Chouteau State of Montana
have appropriated groundwater according to the Montana laws in effect prior to January 1, 1962, as follows:



NW 1/4 Sec. 23 T. 27 R. 6

Indicate point of appropriation and place of use, if possible. Each small square represents 10 acres.

3. The beneficial use on which the claim is based stock water

3. Date or approximate date of earliest beneficial use; and how continuous the use has been Well was drilled in the 1930's and use has been intermittent

4. The amount of groundwater claimed (in miner's inches or gallons per minute) 3 gallons

5. If used for irrigation, give the acreage and description of the lands to which water has been applied and name of the owner thereof not used

6. The means of withdrawing such water from the ground and the location of each well or other means of withdrawal Pump and windmill NW/4 Sec. 23-27-6

7. The date of commencement and completion of the construction of the well, wells, or other works for withdrawal of groundwater Well was drilled in 1930's but records are lost

8. The depth of water table Approx. 80 feet

9. So far as it may be available, the type, size and depth of each well or the general specifications of any other works for the withdrawal of groundwater 6" casing approximately 100 feet deep

10. The estimated amount of groundwater withdrawn each year very little

11. The log of formations encountered in the drilling of each well if available not available

12. Such other information of a similar nature as may be useful in carrying out the policy of this act, including reference to book and page of any county record none

Signature of Owner

Date October 30, 1963

Three copies of this declaration shall be filed by the owner with the County Clerk and Recorder of the county in which the well is located.

Please answer all questions. If not applicable, so state, otherwise state as applicable.

Original to be filed with the County Clerk and Recorder; duplicate to the State Engineer; Triplicate to the School of Mines; Quadruplicate for the Appropriator.



1. The fee for this affidavit is \$2.00.

2. If there is a change in the name of the owner, the fee for this affidavit is \$2.00.

3. The fee for this affidavit is \$2.00.

4. The fee for this affidavit is \$2.00.

5. The fee for this affidavit is \$2.00.

6. The fee for this affidavit is \$2.00.

7. The fee for this affidavit is \$2.00.

STATE OF MONTANA
COUNTY OF CHOUTEAU
Filed: 061 30 1963
at 11:00 o'clock A.
by George W. [Signature] County Clerk
by [Signature] Deputy
Paid \$ 2.00

G12.4

File No.

DUPLICATE

T. 27 N. R. 6 E

County Chouteau

RECEIVED
OCT 31 1963

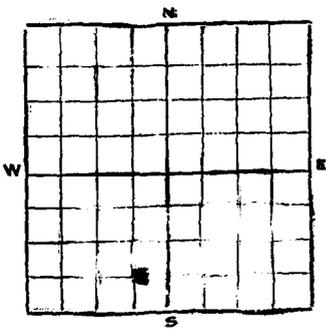
STATE OF MONTANA
ADMINISTRATOR OF GROUNDWATER CODE
OFFICE OF STATE ENGINEER

DECLARATION OF VESTED GROUNDWATER RIGHTS
(Under Chapter 237, Montana Session Laws, 1961)

STATE ENGINEER

1. Joel R. Overholser, et al. of Fort Benton
(Name of Appropriator) (Address) (Town)

County of Chouteau State of Montana
have appropriated groundwater according to the Montana laws in effect prior to January 1, 1962, as follows:



Sec. 35 T. 27. R. 6

Indicate point of appropriation and place of use, if possible. Each small square represents 10 acres.

2. The beneficial use on which the claim is based
groundwater

3. Date or approximate date of earliest beneficial use; and how continuous the use has been
Well was drilled in the 1930's and use has been intermittent

4. The amount of groundwater claimed (in miner's inches or gallons per minute)
3 gallons

5. If used for irrigation, give the acreage and description of the lands to which water has been applied and name of the owner thereof
not used

6. The means of withdrawing such water from the ground and the location of each well or other means of withdrawal
Pump and windmill SWSW Sec. 35

7. The date of commencement and completion of the construction of the well, wells, or other works for withdrawal of groundwater
Well was drilled in the 1930's, but dates are lost

8. The depth of water table
150 feet

9. So far as it may be available, the type, size and depth of each well or the general specifications of any other works for the withdrawal of groundwater
none

10. The estimated amount of groundwater withdrawn each year
Very little

11. The log of formations encountered in the drilling of each well if available
not available

12. Such other information of a similar nature as may be useful in carrying out the policy of this act, including reference to book and page of any county record
none


Signature of Owner
Date

Three copies to be filed by the owner with the County Clerk and Recorder of the county in which the well is located.

Please answer all questions. If not applicable, so state, otherwise the form will be returned.

Original to the County Clerk and Recorder; duplicate to the State Engineer; Triplicate to the School of Mines and Quadruplicate for the Appropriator.

6713



advised reference to these
 pages of use if possible. Each must
 indicate point of observation and
 date.

1. The amount of equipment assigned (in number of units) shall be
2. If need for additional have the material and specifications of the parts
3. If need for additional have the material and specifications of the parts
4. The amount of equipment assigned (in number of units) shall be

1. The date of commencement and completion of the construction of the work shall be indicated by the

2. The date of commencement and completion of the construction of the work shall be indicated by the

3. The date of commencement and completion of the construction of the work shall be indicated by the

4. The date of commencement and completion of the construction of the work shall be indicated by the

5. The date of commencement and completion of the construction of the work shall be indicated by the

STATE OF MONTANA }
 COUNTY OF CHOUTEAU }
 Filed OCT 8 0 1953
 at 11:00 o'clock AM
 By George W. Henry Clerk
James M. Hansen Deputy
 Fee \$ 2.00 Paid