

RECEIVED

FEB 27 1964

T. J. R. ...
County YELLOWSTONE

File No.
ORIGINAL

SECTIONAL AD...

STATE ENGINEER

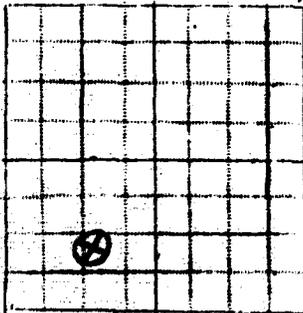
STATE OF MONTANA
ADMINISTRATOR OF GROUNDWATER CODE
OFFICE OF STATE ENGINEER

RECEIVED
JAN 2 1964

DECLARATION of VESTED GROUNDWATER RIGHTS
(Under Chapter 237, Montana Session Laws, 1963)

L. THOMPSON TRACT CO, of 2815, 4th AVE. N. BILLINGS
(Name of Appropriator) (Address) (Town)

County of YELLOWSTONE State of MONTANA
have appropriated groundwater according to the Montana laws in effect prior to
January 1, 1962, as follows:



sec. 3 T. 34E
Indicate point of appropriation
and place of use, if possible.
Each small square represents
10 acres.

2. The beneficial use on which the claim is based
~~Domestic & Stock Water Use~~

3. Date or approximate date of earliest beneficial
use; and how continuous the use has been
~~Continuous - Beginning 1910~~

4. The amount of groundwater claimed (in miner's
inches or gallons per minute
~~ONE GALLON PER MINUTE~~

5. If used for irrigation, give the acreage and
description of the lands to which water has been
applied and name of the owner thereof
~~NOT USED FOR IRRIGATION~~

6. The means of withdrawing such water from the
ground and the location of each well or other
means of withdrawal
~~NEAR 2815 4th AVE. N. BILLINGS~~

7. The date of commencement and completion of the construction of the well, wells,
or other works for withdrawal of groundwater
~~NOT KNOWN; SOURCE IS UNKNOWN~~

8. The depth of water table
~~NOT KNOWN; SOURCE IS UNKNOWN~~

9. So far as it may be available, the type, size and depth of each well or the gen-
eral specifications of any other works for the withdrawal of groundwater
~~FROM ARTESIAN WELL, 6" WELL PIPE, APPROX. 100 FT. DEEP. PIPE INSTALLED 1957~~

10. The estimated amount of groundwater withdrawn each year
~~90,000 GAL.~~

11. The log of formations encountered in the drilling of each well if available
~~NOT AVAILABLE~~

12. Such other information of a similar nature as may be useful in carrying out the
policy of this act, including reference to book and page of any county record
~~NONE~~

Signature of Owner *Harold Thompson*
Date 12-2-63

Three copies to be filed by the owner with the County Clerk and Recorder of the
county in which the well is located.
Please answer all questions. If not applicable, so state, otherwise the form will
be returned.
Original to the County Clerk & Recorder; Duplicate to the State Engineer; Triplicate to
the Montana Bureau of Mines and Geology, and Quadruplicate for the appropriator

11313

721543

STATE OF MISSISSIPPI
County of York
This instrument was filed in my office
this DEC 31 1963 19
at 10:43 o'clock A M.
Lester S. Harding
County Clerk & Recorder
By [Signature] Deputy

File No.

T. 11 R. 34E
County Yellowstone

DUPLICATE

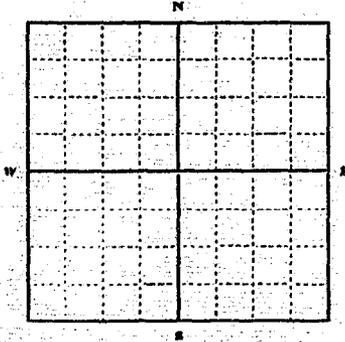
STATE OF MONTANA
ADMINISTRATOR OF GROUNDWATER CODE
OFFICE OF STATE ENGINEER

RECEIVED
DEC 30 1963
STATE ENGINEER

Declaration of Vested Groundwater Rights

(Under Chapter 237, Montana Session Laws, 1961)

1. W. E. St. Louis of Leuster Mont
(Name of Appropriator) (Address) (Town)
County of Yellowstone State of Montana
have appropriated groundwater according to the Montana laws in effect prior to January 1, 1962, as follows:



N.M.A. Sec. 5, T. 11 R. 34E
Indicate point of appropriation and place of use, if possible. Each small square represents 10 acres.

2. The beneficial use on which the claim is based Stocking Cattle

3. Date or approximate date of earliest beneficial use; and how continuous the use has been about 1932

4. The amount of groundwater claimed (in miner's inches or gallons per minute) 1000 gpm

5. If used for irrigation, give the acreage and description of the lands to which water has been applied and name of the owner thereof None

6. The means of withdrawing such water from the ground and the location of each well or other means of withdrawal well

7. The date of commencement and completion of the construction of the well, wells, or other works for withdrawal of groundwater 1932

8. The depth of water table about 200 ft

9. So far as it may be available, the type, size and depth of each well or the general specifications of any other works for the withdrawal of groundwater 1 well

10. The estimated amount of groundwater withdrawn each year several hundred gpm

11. The log of formations encountered in the drilling of each well if available see well log

12. Such other information of a similar nature as may be useful in carrying out the policy of this act, including reference to book and page of any county record None

Signature of Owner W. E. St. Louis
Date Dec 30, 1963

Three copies to be filed by the owner with the County Clerk and Recorder of the county in which the well is located.

Please answer all questions. If not applicable, so state, otherwise the form will be returned.

Original to the County Clerk and Recorder; Duplicate to the State Engineer; Triuplicate to the Montana Bureau of Mines and Geology, and Quadruplicate for the Appropriator.

5

File No. _____
and
DUPLICATE

T. 4N R. 34E
County Yellowstone


STATE OF MONTANA
ADMINISTRATOR OF GROUNDWATER CODE
OFFICE OF STATE ENGINEER

RECEIVED
DEC 30 1963
STATE ENGINEER

Declaration of Vested Groundwater Rights

(Under Chapter 237, Montana Session Laws, 1961)

1. W. E. St. Johns of Cluster Mont
(Name of Appropriator) (Address) (Town)
County of Yellowstone State of Montana
have appropriated groundwater according to the Montana laws in effect prior to January 1, 1962, as follows:



North Sec. 5 T. 4N R. 34E
Indicate point of appropriation and place of use, if possible. Each small square represents 10 acres.

- 2. The beneficial use on which the claim is based Watering Cattle
- 3. Date or approximate date of earliest beneficial use; and how continuous the use has been about 1932
about 10 gal. Per Minute
- 4. The amount of groundwater claimed (in miner's inches or gallons per minute) at 10 gal. a Minute
- 5. If used for irrigation, give the acreage and description of the lands to which water has been applied and name of the owner thereof None
- 6. The means of withdrawing such water from the ground and the location of each well or other means of withdrawal surface
- 7. The date of commencement and completion of the construction of the well, wells, or other works for withdrawal of groundwater about 1932
- 8. The depth of water table about 5 feet
- 9. So far as it may be available, the type, size and depth of each well or the general specifications of any other works for the withdrawal of groundwater.
about 8 ft diameter
- 10. The estimated amount of groundwater withdrawn each year several Hundred Gal.
- 11. The log of formations encountered in the drilling of each well if available.
None
- 12. Such other information of a similar nature as may be useful in carrying out the policy of this act, including reference to book and page of any county record None

Signature of Owner W. E. St. Johns
Date Dec 30, 1963

Three copies to be filed by the owner with the County Clerk and Recorder of the county in which the well is located.

Please answer all questions. If not applicable, so state, otherwise the form will be returned.

Original to the County Clerk and Recorder; Duplicate to the State Engineer; Triplicates to the Montana Bureau of Mines and Geology, and Quadruplicate for the Appropriator.

721115

STATE OF MONTANA
County of Yellowstone

This instrument was filed on
this _____ day of _____ 1963

at 8:22 o'clock A M.
For my faithfulness,
County Clerk & Recorder

By J. W. [Signature] Deputy

GW-4

File No.

T 47 R 34^E

DUPLICATE

County Yellowstone

STATE OF MONTANA
ADMINISTRATOR OF GROUNDWATER CODE
OFFICE OF STATE ENGINEER

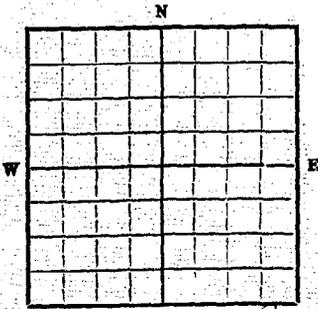
RECEIVED
DEC 30 1963

Declaration of Vested Groundwater Rights

(Under Chapter 237, Montana Session Laws, 1961)

STATE ENGINEER

1. Keller Land & Cattle Co., of Bx 142 Custer
(Name of Appropriator) (Address) (Town)
County of Yellowstone State of Mont.
have appropriated groundwater according to the Montana laws in effect prior to January 1, 1962, as follows:



frac. Lot 4 S of R 34 E
1/4 Sec. 4 T 47 R 34 E

Indicate point of appropriation and place of use, if possible. Each small square represents 10 acres.

2. The beneficial use on which the claim is based stock and pasture use

3. Date or approximate date of earliest beneficial use; and how continuous the use has been 1926

4. The amount of groundwater claimed (in miner's inches or gallons per minute) 1.0 gal per min

5. If used for irrigation, give the acreage and description of the lands to which water has been applied and name of the owner thereof

6. The means of withdrawing such water from the ground and the location of each well or other means of withdrawal electricity deep well pump

7. The date of commencement and completion of the construction of the well, wells, or other works for withdrawal of groundwater 1926

8. The depth of water table 22 ft from top of ground

9. So far as it may be available, the type, size and depth of each well or the general specifications of any other works for the withdrawal of groundwater 6" casing 55 ft deep

10. The estimated amount of groundwater withdrawn each year 465,000 gal approx 300 cattle for 5 mo

11. The log of formations encountered in the drilling of each well if available not available

12. Such other information of a similar nature as may be useful in carrying out the policy of this act, including reference to book and page of any county record

Signature of Owner Keller Land & Cattle Co.

Date Dec 19, 1963

Three copies to be filed by the owner with the County Clerk and Recorder of the county in which the well is located.

Please answer all questions. If not applicable, so state, otherwise the form will be returned.

Original to the County Clerk and Recorder; duplicate to the State Engineer; Triplicate to the School of Mines and Quaduplicate for the Appropriator.

721034

STATE OF INDIANA
County of [unclear]

City office
DEC 27 1963

*Jaw
2nd*

Subscribed and sworn to before me this 27th day of December 1963, at [unclear] Indiana.
[Signature]

Notary Public for the State of Indiana

My commission expires on [unclear] 1963.

File No.

DUPLICATE

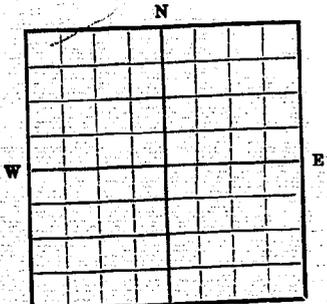
T. 47 R. 34
County Yellowstone

STATE OF MONTANA
ADMINISTRATOR OF GROUNDWATER CODE
OFFICE OF STATE ENGINEER

RECEIVED
DEC 30 1963
STATE ENGINEER

Declaration of Vested Groundwater Rights
(Under Chapter 237, Montana Session Laws, 1961)

1. Wm Keller of Rt 142 Custer
(Name of Appropriator) (Address) (Town)
County of Yellow State of Mont
have appropriated groundwater according to the Montana laws in effect prior to January 1, 1962, as follows:



Town of Custer
1/4 Sec. 6 T. 47 R. 34 E
Indicate point of appropriation and place of use, if possible. Each small square represents 10 acres.

- The beneficial use on which the claim is based Local use
- Date or approximate date of earliest beneficial use; and how continuous the use has been 1926
- The amount of groundwater claimed (in miner's inches or gallons per minute) Approx 10 gal per min
- If used for irrigation, give the acreage and description of the lands to which water has been applied and name of the owner thereof
- The means of withdrawing such water from the ground and the location of each well or other means of withdrawal electricity
- The date of commencement and completion of the construction of the well, wells, or other works for withdrawal of groundwater
- The depth of water table 20 ft from top of ground
- So far as it may be available, the type, size and depth of each well or the general specifications of any other works for the withdrawal of groundwater
- The estimated amount of groundwater withdrawn each year about \$261.000
- The log of formations encountered in the drilling of each well if available not available
- Such other information of a similar nature as may be useful in carrying out the policy of this act, including reference to book and page of any county record

Signature of Owner Wm Keller
Date Dec 19, 1963

Three copies to be filed by the owner with the County Clerk and Recorder of the county in which the well is located.

Please answer all questions. If not applicable, so state, otherwise the form will be returned.

Original to the County Clerk and Recorder; duplicate to the State Engineer; Triplicate to the School of Mines and Quadruplicate for the Appropriator.

721038

STATE OF MONTANA
County of _____

This instrument is
dated 1-22

DEC 27 1963

By Jaw
20

Deputy

GW-4

File No.

T 471 R 32 E 6
County Yellowstone

DUPLICATE

STATE OF MONTANA
ADMINISTRATOR OF GROUNDWATER CODE
OFFICE OF STATE ENGINEER


RECEIVED
DEC 30 1963

Declaration of Vested Groundwater Rights

(Under Chapter 237, Montana Session Laws, 1961)

STATE ENGINEER

1. J. Williams Keller, of Box 32 Custer
(Name of Appropriator) (Address) (Town)
County of Yone State of Mont
have appropriated groundwater according to the Montana laws in effect prior to January 1, 1962, as follows:



Town of Custer
1/4 Sec. 6 T47 R32 E

Indicate point of appropriation and place of use, if possible. Each small square represents 10 acres.

- 2. The beneficial use on which the claim is based Home use
- 3. Date or approximate date of earliest beneficial use; and how continuous the use has been 1954 ever since
- 4. The amount of groundwater claimed (in miner's inches or gallons per minute) over 10 gal per min
- 5. If used for irrigation, give the acreage and description of the lands to which water has been applied and name of the owner thereof
- 6. The means of withdrawing such water from the ground and the location of each well or other means of withdrawal electricity

- 7. The date of commencement and completion of the construction of the well, wells, or other works for withdrawal of groundwater 1954
- 8. The depth of water table approx 20 ft
- 9. So far as it may be available, the type, size and depth of each well or the general specifications of any other works for the withdrawal of groundwater 2 1/2 inch casing about 90 ft deep
- 10. The estimated amount of groundwater withdrawn each year 465,000
- 11. The log of formations encountered in the drilling of each well if available not available
- 12. Such other information of a similar nature as may be useful in carrying out the policy of this act, including reference to book and page of any county record

Signature of Owner J. Williams Keller
Date Dec. 18, 1963

Three copies to be filed by the owner with the County Clerk and Recorder of the county in which the well is located.

Please answer all questions. If not applicable, so state, otherwise the form will be returned.

Original to the County Clerk and Recorder; duplicate to the State Engineer; Triplicate to the School of Mines and Quadruplicate for the Appropriator.

6

721028

UNITED STATES DEPARTMENT OF JUSTICE

U.S. DEPARTMENT OF JUSTICE

1:12 P.

DEC 27 1954

Jan 20

U.S. DEPARTMENT OF JUSTICE
FEDERAL BUREAU OF INVESTIGATION
WASHINGTON, D. C. 20535

U.S. DEPARTMENT OF JUSTICE
FEDERAL BUREAU OF INVESTIGATION
WASHINGTON, D. C. 20535

File No.....

T. 4th R. 34

6

ORIGINAL

County.....


STATE OF MONTANA
ADMINISTRATOR OF GROUNDWATER RIGHTS
OFFICE OF STATE ENGINEER

RECEIVED
JAN 2 1964

DECLARATION of VESTED GROUNDWATER RIGHTS
(Under Chapter 237, Montana Session Laws, 1961)

I, John W. Rouben, of Water,
(Name of Appropriator) (Address) (Town)

County of Yellowstone State of Montana
have appropriated groundwater according to the Montana laws in effect prior to
January 1, 1962, as follows:



SENE 14 34
Indicate point of appropriation
and place of use, if possible.
Each small square represents
10 acres.

2. The beneficial use on which the claim is based
Water for the Rouben
3. Date or approximate date of earliest beneficial
use; and how continuous the use has been
1920s - 1944 - continuous
4. The amount of groundwater claimed (in miner's
inches or gallons per minute) per acre
5. If used for irrigation, give the acreage and
description of the lands to which water has been
applied and name of the owner thereof
10 acres for irrigation
6. The means of withdrawing such water from the
ground and the location of each well or other
means of withdrawal per pump
7. The date of commencement and completion of the construction of the well, wells,
or other works for withdrawal of groundwater about 1920s - 1947
8. The depth of water table 20 ft.
9. So far as it may be available, the type, size and depth of each well or the gen-
eral specifications of any other works for the withdrawal of groundwater
per pump
10. The estimated amount of groundwater withdrawn each year
11. The log of formations encountered in the drilling of each well if available
12. Such other information of a similar nature as may be useful in carrying out the
policy of this act, including reference to book and page of any county record
per pump

Signature of Owner [Signature]
Date Jan 2, 1964

Three copies to be filed by the owner with the County Clerk and Recorder of the
county in which the well is located.
Please answer all questions. If not applicable, so state, otherwise the form will
be returned.
Original to the County Clerk & Recorder; Duplicate to the State Engineer; Triplicate
to the Montana Bureau of Mines and Geology, and Quadruplicate for the appropriator

File No.....

T. 4^N R. 34

ORIGINAL

County.....

STATE OF MONTANA
ADMINISTRATOR OF GROUNDWATER
OFFICE OF STATE ENGINEER


RECEIVED
JAN 2 1964

DECLARATION of VESTED GROUNDWATER RIGHTS
(Under Chapter 237, Montana Session Laws, 1961)

1. Edward W. Kowen of Custer
(Name of Appropriator) (Address) (Town)

County of Yellowstone State of Montana

have appropriated groundwater according to the Montana laws in effect prior to January 1, 1962, as follows:



S.E. 1/4 T. 4 N. R. 34 E

Indicate point of appropriation and place of use, if possible. Each small square represents 10 acres.

2. The beneficial use on which the claim is based
farm use & stock water

3. Date or approximate date of earliest beneficial use; and how continuous the use has been
1917 - 1918 - continuous

4. The amount of groundwater claimed (in miner's inches or gallons per minute)
100 gpm

5. If used for irrigation, give the acreage and description of the lands to which water has been applied and name of the owner thereof
Not used for irrigation

6. The means of withdrawing such water from the ground and the location of each well or other means of withdrawal
Electric Pump

7. The date of commencement and completion of the construction of the well, wells, or other works for withdrawal of groundwater
drilled 1917 - 25 ft.

8. The depth of water table

9. So far as it may be available, the type, size and depth of each well or the general specifications of any other works for the withdrawal of groundwater
drilled well - casing 12 in. dia. - 25 ft. deep

10. The estimated amount of groundwater withdrawn each year
500,000 gal per year

11. The log of formations encountered in the drilling of each well if available

12. Such other information of a similar nature as may be useful in carrying out the policy of this act, including reference to book and page of any county record

Signature of Owner Edward W. Kowen
Date Jan 30, 1963

Three copies to be filed by the owner with the County Clerk and Recorder of the county in which the well is located. Please answer all questions. If not applicable, so state, otherwise the form will be returned.

Original to the County Clerk & Recorder; Duplicate to the State Engineer; Triplicate to the Montana Bureau of Mines and Geology, and Quadruplicate for the appropriator

721648

RECEIVED
County Clerk's Office
Date filed: DEC 31 1983 in my office
at 2:14 P.M.
County Clerk & Recorder
By: *MX*

File No.

T 4N R 34 E

DUPLICATE

County Yellowstone

STATE OF MONTANA
ADMINISTRATOR OF GROUNDWATER CODE
OFFICE OF STATE ENGINEER

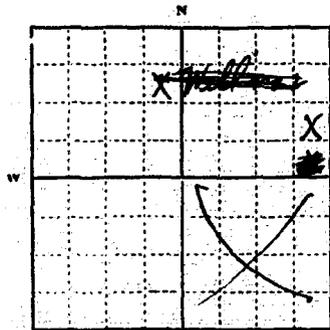
RECEIVED
DEC 30 1963

Declaration of Vested Groundwater Rights

(Under Chapter 237, Montana Session Laws, 1961)

STATE ENGINEER

1. George Hatcherhill, of Mont Custer
(Name of Appropriator) (Address) (Town)
County of Yellowstone State of Mont
have appropriated groundwater according to the Montana laws in effect prior to January 1, 1962, as follows:



lots 23, 24, 25, 26, 27, 28, 29, 30, 31, 32, 33, 34, 35
1/4 Sec. 6 T. 4N R. 34 E

Indicate point of appropriation and place of use, if possible. Each small square represents 10 acres.

2. The beneficial use on which the claim is based Household and stock water

3. Date or approximate date of earliest beneficial use; and how continuous the use has been continuous since about 1900

4. The amount of groundwater claimed (in miner's inches or gallons per minute) about 1.5 gpm per acre

5. If used for irrigation, give the acreage and description of the lands to which water has been applied and name of the owner thereof
unknown

6. The means of withdrawing such water from the ground and the location of each well or other means of withdrawal auger hole on section 1 and hand pump on well no 2

7. The date of commencement and completion of the construction of the well, wells, or other works for withdrawal of groundwater unknown

8. The depth of water table 2.5 feet

9. So far as it may be available, the type, size and depth of each well or the general specifications of any other works for the withdrawal of groundwater 4 inch casing about 100 ft deep

10. The estimated amount of groundwater withdrawn each year 750,000 gal

11. The log of formations encountered in the drilling of each well if available unknown

12. Such other information of a similar nature as may be useful in carrying out the policy of this act, including reference to book and page of any county record unknown

Signature of Owner George Hatcherhill
Date Dec. 29, 1963

Three copies to be filed by the owner with the County Clerk and Recorder of the county in which the well is located.

Please answer all questions. If not applicable, so state, otherwise the form will be returned.

Original to the County Clerk and Recorder; Duplicate to the State Engineer; Triplicate to the Montana Bureau of Mines and Geology, and Quadruplicate for the Appropriator.

721184

STATE OF MONTANA,
County of Yellowstone,
This instrument was filed in my office
this 30 day of Dec 1963
at 11:14 o'clock A.M.
Edison S. Redding,
County Clerk & Recorder
Dputy

\$9.00

File No.....

T. AN R. 3AE

ORIGINAL

County YELLOWSTONE

STATE OF MONTANA
ADMINISTRATOR OF GROUNDWATER CODE
OFFICE OF STATE ENGINEER


DECLARATION OF VESTED GROUNDWATER RIGHTS
(Under Chapter 237, Montana Session Laws, 1961)

RECEIVED
JAN 2 1964
STATE ENGINEER

1. THOMPSON & KELLY, of 3815 1st AVE. N. BILLINGS
(Name of Appropriator) (Address) (Town)

County of YELLOWSTONE State of MONTANA

have appropriated groundwater according to the Montana laws in effect prior to January 1, 1962, as follows:



3W - Sec. 16 T. 1N R. 3AE
Indicate point of appropriation and place of use, if possible. Each small square represents 10 acres.

2. The beneficial use on which the claim is based
DOMESTIC & STOCK WATER USE

3. Date or approximate date of earliest beneficial use; and how continuous the use has been
CONTINUOUS BEGINNING 1910

4. The amount of groundwater claimed (in miner's inches or gallons per minute)
ONE GALLON PER MINUTE

5. If used for irrigation, give the acreage and description of the lands to which water has been applied and name of the owner thereof
NOT USED FOR IRRIG.

6. The means of withdrawing such water from the ground and the location of each well or other means of withdrawal
FLOWING ARTESIAN, TUBEL PIPE

7. The date of commencement and completion of the construction of the well, wells, or other works for withdrawal of groundwater
1910

8. The depth of water table
NOT KNOWN, SOURCE IS ARTESIAN

9. So far as it may be available, the type, size and depth of each well or the general specifications of any other works for the withdrawal of groundwater
FLOWING ARTESIAN 4" WELL PIPE, DEPTH APPROX. 200 FT.

10. The estimated amount of groundwater withdrawn each year
90,000 GAL.

11. The log of formations encountered in the drilling of each well if available
NOT KNOWN

12. Such other information of a similar nature as may be useful in carrying out the policy of this act, including reference to book and page of any county record
NONE AVAILABLE

Signature of Owner Walter Thompson
Date 1-2-63

Three copies to be filed by the owner with the County Clerk and Recorder of the county in which the well is located.

Please answer all questions. If not applicable, so state, otherwise the form will be returned.

Original to the County Clerk & Recorder; Duplicate to the State Engineer; Triplicate to the Montana Bureau of mines and Geology, and Quadruplicate for the appropriator

1
0

721552

STATE OF MONTANA,
County of Yellowstone,
This instrument was filed in my office
this DEC 31, 1953
at 10:52 A. M.
County Clerk & Recorder
By [Signature] Deputy

GW

File No.

DUPLICATE

T.H.R. 342
County: Yellowstone


STATE OF MONTANA
ADMINISTRATOR OF GROUNDWATER CODE
OFFICE OF STATE ENGINEER

RECEIVED
DEC 26 1963

Declaration of Vested Groundwater Rights
(Under Chapter 237, Montana Session Laws, 1961)

STATE ENGINEER

1. Joseph H. Ruff of Montana Custer
(Name of Appropriator) (Address) (Town)
County of Yellowstone State of Montana
have appropriated groundwater according to the Montana laws in effect prior to January 1, 1962, as follows:



S² 2 1/4 Sec 19 T4N R23E

Indicate point of appropriation and place of use, if possible. Each small square represents 10 acres.

- 2. The beneficial use on which the claim is based The well is used for stock water.
- 3. Date or approximate date of earliest beneficial use; and how continuous the use has been 1947 Used continually since then.
- 4. The amount of groundwater claimed (in miner's inches or gallons per minute) 10 gallons per minute.
- 5. If used for irrigation, give the acreage and description of the lands to which water has been applied and name of the owner thereof Does not apply to this well.
- 6. The means of withdrawing such water from the ground and the location of each well or other means of withdrawal Electric ho for and pump jack.

- 7. The date of commencement and completion of the construction of the well, wells, or other works for withdrawal of groundwater Unknown.
- 8. The depth of water table 90 ft.
- 9. So far as it may be available, the type, size and depth of each well or the general specifications of any other works for the withdrawal of groundwater Size: 6 in. Depth: 200 ft. For withdrawal it uses 1 1/2 in. pipe and a steel rod.
- 10. The estimated amount of groundwater withdrawn each year 15,000 gallons.
- 11. The log of formations encountered in the drilling of each well if available Not available.
- 12. Such other information of a similar nature as may be useful in carrying out the policy of this act, including reference to book and page of any county record None.

Signature of Owner

Date

Joseph H. Ruff
Dec. 23 1963

Three copies to be filed by the owner with the County Clerk and Recorder of the county in which the well is located.

Please answer all questions. If not applicable, so state, otherwise the form will be returned.

Original to the County Clerk and Recorder; duplicate to the State Engineer; Triplicate to the School of Mines and Quadruplicate for the Appropriator.

12878

GW

File No.

DUPLICATE

T.H. Ruff 19
County Yellowstone


STATE OF MONTANA
ADMINISTRATOR OF GROUNDWATER CODE
OFFICE OF STATE ENGINEER

RECEIVED
DEC 26 1968

Declaration of Vested Groundwater Rights
(Under Chapter 287, Montana Session Laws, 1961)

STATE ENGINEER

1. Joseph H. Ruff of Montana Custer
(Name of Appropriator) (Address) (Town)
County of Yellowstone State of Montana
have appropriated groundwater according to the Montana laws in effect prior to January 1, 1962, as follows:



S 32 E 1/4 Sec 19 T 44 N R 32 E

Indicate point of appropriation and place of use, if possible. Each small square represents 10 acres.

- 2. The beneficial use on which the claim is based The well is used for stock water.
- 3. Date or approximate date of earliest beneficial use; and how continuous the use has been 1947 Used continually since then.
- 4. The amount of groundwater claimed (in miner's inches or gallons per minute) 10 gallons per minute.
- 5. If used for irrigation, give the acreage and description of the lands to which water has been applied and name of the owner thereof Does not apply to this well.
- 6. The means of withdrawing such water from the ground and the location of each well or other means of withdrawal Electric motor and pump jack.

- 7. The date of commencement and completion of the construction of the well, wells, or other works for withdrawal of groundwater Unknown.
- 8. The depth of water table 90 ft.
- 9. So far as it may be available, the type, size and depth of each well or the general specifications of any other works for the withdrawal of groundwater Size: 6 in. Depth: 200 ft. For withdrawal it uses 1 1/2 inch and a steel rod.
- 10. The estimated amount of groundwater withdrawn each year 75,000 gallons.
- 11. The log of formations encountered in the drilling of each well if available Not available.
- 12. Such other information of a similar nature as may be useful in carrying out the policy of this act, including reference to book and page of any county record None.

Signature of Owner Joseph H. Ruff
Date Dec. 27 1968

Three copies to be filed by the owner with the County Clerk and Recorder of the county in which the well is located.

Please answer all questions. If not applicable, so state, otherwise the form will be returned.

Original to the County Clerk and Recorder; duplicate to the State Engineer; Triplicate to the School of Mines and Quadruplicate for the Appropriator.

720489

STATE OF MONTANA,
County of Yellowstone

This instrument is duly acknowledged before me, a duly qualified and acting Notary Public for the State of Montana, on this 23 day of December, 1968.

at 11:03 o'clock P. M.

County Clerk & Recorder

By [Signature] Deputy

File No.

T. 4 R. 34

County Yellowstone

DUPLICATE

STATE OF MONTANA
ADMINISTRATOR OF GROUNDWATER CODE
OFFICE OF STATE ENGINEER

RECEIVED

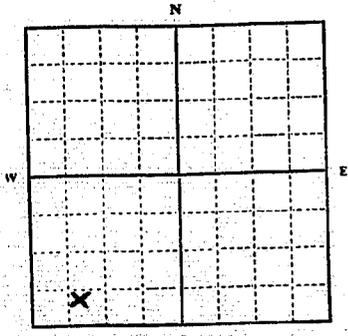
JAN 2 19 62

Declaration of Vested Groundwater Rights

STATE ENCL

(Under Chapter 237, Montana Session Laws, 1961)

1. Merle Hudson, of Quasichell, Montana
(Name of Appropriator) (Address) (Town)
County of Yellowstone State of Montana
have appropriated groundwater according to the Montana laws in effect prior to January 1, 1962, as follows:



SW 1/4 Sec 20 T. 4 R. 34
Indicate point of appropriation and place of use, if possible. Each small square represents 10 acres.

- 2. The beneficial use on which the claim is based. Stock feed
- 3. Date or approximate date of earliest beneficial use; and how continuous the use has been. about 1943 and has been used continuously since
- 4. The amount of groundwater claimed (in miner's inches or gallons per minute). 10 gallons per minute
- 5. If used for irrigation, give the acreage and description of the lands to which water has been applied, and name of the owner thereof. not used for irrigation
- 6. The means of withdrawing such water from the ground and the location of each well or other means of withdrawal. flexible motor and pump jack
- 7. The date of commencement and completion of the construction of the well, wells, or other works for withdrawal of groundwater. 1943
- 8. The depth of water table. 30 ft
- 9. So far as it may be available, the type, size and depth of each well or the general specifications of any other works for the withdrawal of groundwater. 6 in casing - 60 ft deep well 1 1/2 in pipe
- 10. The estimated amount of groundwater withdrawn each year. 200,000 gallons
- 11. The log of formations encountered in the drilling of each well if available. not known
- 12. Such other information of a similar nature as may be useful in carrying out the policy of this act, including reference to book and page of any county record. none known

Signature of Owner Merle Hudson
Date 12/30/65

Three copies to be filed by the owner with the County Clerk and Recorder of the county in which the well is located.
Please answer all questions. If not applicable, so state, otherwise the form will be returned.

Original to the County Clerk and Recorder; Duplicate to the State Engineer; Triplicate to the Montana Bureau of Mines and Geology, and Quadruplicate for the Appropriator. 18544

721813

STATE OF MONTANA
County of Yellowstone

This instrument was filed in my office
this 31 day of DEC 1958
at 7:58 o'clock P M.

Edmon S. Redding,
County Clerk & Recorder

By [Signature] Deputy

937662

STATE OF MINNESOTA

County of _____

FILE NO. _____

FILED _____

JUN 8 1973

by Gaul

20

File No.

T. 40 R 24
County Yellowstone

DUPLICATE

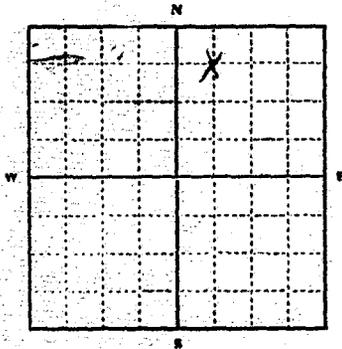
STATE OF MONTANA
ADMINISTRATOR OF GROUNDWATER CODE
OFFICE OF STATE ENGINEER

RECEIVE
JAN 2 1964

Declaration of Vested Groundwater Rights ENGINEER

(Under Chapter 237, Montana Session Laws, 1961)

1. Merle Hudson of Missoula Montana
(Name of Appropriator) (Address) (Town)
County of Yellowstone State of Montana
have appropriated groundwater according to the Montana laws in effect prior to January 1, 1962, as follows:



NW 1/4 NE Sec 29 T. 4 R. 24

Indicate point of appropriation and place of use, if possible. Each small square represents 10 acres.

- 2. The beneficial use on which the claim is based Stock Well and house use
- 3. Date or approximate date of earliest beneficial use; and how continuous the use has been. This well has been in use for 40 years and has been used continuously since
- 4. The amount of groundwater claimed (in miner's inches or gallons per minute) 15 gallon per minute
- 5. If used for irrigation, give the acreage and description of the lands to which water has been applied and name of the owner thereof not used for irrigation
- 6. The means of withdrawing such water from the ground and the location of each well or other means of withdrawal Water pressure system

7. The date of commencement and completion of the construction of the well, wells, or other works for withdrawal of groundwater About 1923

8. The depth of water table 30 ft.

9. So far as it may be available, the type, size and depth of each well or the general specifications of any other works for the withdrawal of groundwater 1 1/2 in casing - 6 ft deep with 1 1/2 in plastic pipe

10. The estimated amount of groundwater withdrawn each year 300,000 gallon

11. The log of formations encountered in the drilling of each well if available not known

12. Such other information of a similar nature as may be useful in carrying out the policy of this act, including reference to book and page of any county record none known

Signature of Owner Merle Hudson

Date 1/2/59/65

Three copies to be filed by the owner with the County Clerk and Recorder of the county in which the well is located.

Please answer all questions. If not applicable, so state, otherwise the form will be returned.

Original to the County Clerk and Recorder; Duplicate to the State Engineer; Triplicate to the Montana Bureau of Mines and Geology, and Quadruplicate for the Appropriator.

721814

STATE OF TEXAS
COUNTY OF _____
I, _____, Clerk of the County, do hereby certify that the within and foregoing is a true and correct copy of the _____ as the same appears from the records of the County of _____, State of Texas.
Witness my hand and the seal of the County at _____, Texas, this _____ day of _____, 1968.
By: *JLL*
200

DEC 31 1968
P.M.

STATE OF MONTANA
ADMINISTRATOR OF GROUNDWATER CODE
MONTANA WATER RESOURCES BOARD

JAN 6 1971

DRILLER'S LOG

Indicate the character, color, thickness of strata such as soil, clay, sand, gravel, shale, sandstone, etc. Show depth at which water is found and height to which water rises in well.

NOTICE OF COMPLETION OF GROUNDWATER APPROPRIATION BY MEANS OF WELL

Developed after January 1, 1962

(Under Chapter 237 Montana Session Laws, 1961, as amended)

This form to be prepared by driller, and three copies to be filed by the owner with the County Clerk and Recorder in the county in which the well is located; last copy to be retained by driller. Please answer all questions. If not applicable, so state, otherwise the form may be returned.

Owner Harvey Nelson
Address Broadview, Mont

For Administrator's Use	
File	<u>874225</u>
	<u>January 5, 1971</u>
	<u>9:00 a.m.</u>
GW 1	

Date well started 12-19-70
completed 12-27-70

Type of well Drilled
(Dug, driven, bored or drilled)

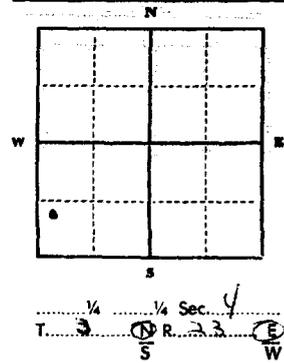
Equipment used Rotary
(Chain drill, rotary or other)

Water Use: Domestic Municipal Stock Irrigation
Industrial Drainage Other Garden/Lawn

*Describe _____
USE: If used for irrigation, industrial, drainage or other. Explain, state number of acres and location or other data (i.e. Lot, Block and Addition).

ESTIMATED ANNUAL WITHDRAWAL

Size of Drilled Hole	Size and Weight of Casing	From (Foot)	To (Foot)	PERFORATIONS		
				Kind Size	From (Foot)	To (Foot)
<u>7/8</u>	<u>6" HD pipe</u>	<u>0</u>	<u>160</u>	<u>1/2" drilled</u>	<u>40-60</u>	<u>60</u>



Static water level 130 ft.*
Pumping water level 190 ft.*
at 6 gallons per minute,
measured 30 minutes after pumping began.
*Measured from ground level.
Well developed by air
for 4 hours.
Power _____ Pump _____ HP
Remarks: (Gravel packing, cementing, packers, type of shutoff)

INDICATE LOCATION OF WELL AND PLACE OF USE, IF POSSIBLE. EACH SMALL SQUARE REPRESENTS 40 ACRES.

Driller's Signature Charles Kelly
Driller's Address Roundup, Mont

LICENSE NO. 169

Top of Ground		(Elev. above sea level)
From (Foot)	To (Foot)	
<u>0</u>	<u>42</u>	<u>brown sandy clay</u>
<u>42</u>	<u>58</u>	<u>sandy shale</u>
<u>58</u>	<u>147</u>	<u>blue shale</u>
<u>147</u>	<u>238</u>	<u>blue shale transition</u>
<u>238</u>	<u>253</u>	<u>Hard grey shale</u>
<u>253</u>	<u>270</u>	<u>end of well above</u>

270 Show exact depth of bottom

47972

174235

STATE OF MONTANA
ADMINISTRATOR OF GROUNDWATER CODE
MONTANA WATER RESOURCES BOARD

NOTICE OF COMPLETION OF GROUNDWATER
APPROPRIATION BY MEANS OF WELL
Developed after January 1, 1962
(Under Chapter 237 Montana Session Laws, 1961, as amended)

This form to be prepared by driller, and three copies to be filed by the owner with the County Clerk and Recorder in the county in which the well is located, last copy to be retained by driller. Please answer all questions. If not applicable, so state, otherwise the form may be returned.

Owner Henry Nelson

Address Black River, Mont

Date well started 12-19-70

completed 12-27-70

Driller Bill

For Administrator's Use
File # 874235
Henry Nelson
January 5, 1971

Top of Ground

From (feet)	To (feet)	(Show depth sea level)
0	24	shale and clay
24	37	very little
37	50	blue shale

DRILLER'S LOG
Indicate the character, color, thickness of strata such as soil, clay, sand, gravel, shale, sandstone, etc. Show depth at which water is found and height to which water rises in well.

STATE OF MONTANA }
County of Teton }
This instrument was filed in my office
this JAN 5 1971
at 9:00 A.M.
By [Signature] Deputy

STATE OF MONTANA
 County of YELLOWSTONE
 This instrument is filed
 JAN 5 9:00
 at
 BY

STATE OF MONTANA
 ADMINISTRATOR OF GROUNDWATER CODE
 MONTANA WATER RESOURCES BOARD

NOTICE OF COMPLETION OF GROUNDWATER APPROPRIATION BY MEANS OF WELL
 Developed after January 1, 1962

(Under Chapter 237 Montana Session Laws, 1961, as amended)
 This form to be prepared by driller, and three copies to be filed by the owner with the County Clerk and Recorder in the county in which the well is located, last copy to be retained by driller. Please answer all questions. If not applicable, so state, otherwise the form may be returned.

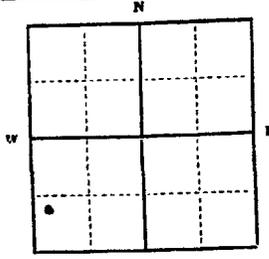
Owner Hursey Nelson
 Address Roundup, Mont
 Date well started 12-19-70
 completed 12-27-70
 Type of well Drilled
 Equipment used Rotary
 Water Use: Domestic Municipal Stock Irrigation
 Industrial Drainage Other Garden/Lawn

For Administrator's Use
 File # 874235
January 5, 1971
G.O.O.A.M.
 GW 1

*Describe
 USE: If used for irrigation, industrial, drainage or other. Explain, state number of acres and location or other data (i.e. Lot, Block and Addition).

ESTIMATED ANNUAL WITHDRAWAL

Size of Drilled Hole	Size and Weight of Casing	From (Feet)	To (Feet)	PERFORATIONS		
				Kind Size	From (Feet)	To (Feet)
<u>7 7/8</u>	<u>6" HD. pipe</u>	<u>0</u>	<u>160</u>	<u>1/2" drilled</u>	<u>40-00</u>	<u>60</u>



Static water level 130 ft.*
 Pumping water level 180 ft.*
 at 10 gallons per minute,
 measured 30 minutes after pumping began.
 *Measured from ground level.
 Well developed by Air
 for 4 hours.
 Power..... Pump..... HP
 Remarks: (Gravel packing, cementing, packers, type of shutoff)

1/4 SW 1/4 Sec. 4
 T. 2 N. R. 23 E.

INDICATE LOCATION OF WELL AND PLACE OF USE, IF POSSIBLE. EACH SMALL SQUARE REPRESENTS 40 ACRES.

Driller's Signature Charles Kelly
 Driller's Address Roundup, Mont.

LICENSE NO. 169

County YELLOWSTONE

DRILLER'S LOG

Indicate the character, color, thickness of strata such as soil, clay, sand, gravel, shale, sandstone, etc. Show depth at which water is found and height to which water rises in well.

Top of Ground (Elev. above sea level)

From (Feet)	To (Feet)	
<u>0</u>	<u>42</u>	<u>brown sandy clay</u>
<u>42</u>	<u>58</u>	<u>sandy shale</u>
<u>58</u>	<u>147</u>	<u>blue shale</u>
<u>147</u>	<u>238</u>	<u>blue shale / transition which</u>
<u>238</u>	<u>253</u>	<u>Hard gray shale</u>
<u>253</u>	<u>270</u>	<u>end of well above</u>

270 Show exact depth of bottom

177750

RECEIVED

County YELLOWSTONE

STATE OF MONTANA
ADMINISTRATOR OF GROUNDWATER CODE
MONTANA WATER RESOURCES BOARD

NOV 1 1972

DRILLER'S LOG

Indicate the character, color, thickness of strata such as soil, clay, sand, gravel, shale, sandstone, etc. Show depth at which water is found and height to which water rises in well.

NOTICE OF COMPLETION OF GROUNDWATER
APPROPRIATION BY MEANS OF WELL

Developed after January 1, 1962

(Under Chapter 237 Montana Session Laws, 1961, as amended)

This form to be prepared by driller, and three copies to be filed by the owner with the County Clerk and Recorder in the county in which the well is located, last copy to be retained by driller. Please answer all questions. If not applicable, so state, otherwise the form may be returned.

Owner Harvey Nelson

Address Roundham, Mont.

Date well started Sept. 20, 1972

completed Oct. 5, 1972

Type of well Drilled

Equipment used Rotary

Water Use: Domestic Municipal Stock Irrigation

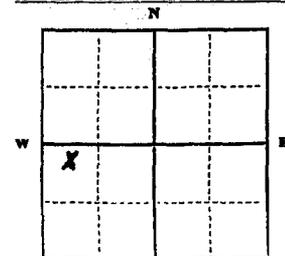
Industrial Drainage Other * Garden/Lawn

*Describe

USE: If used for irrigation, industrial, drainage or other. Explain, state number of acres and location or other data (i.e. Lot, Block and Addition).

ESTIMATED ANNUAL WITHDRAWAL 180,000

Size of Drilled Hole	Size and Weight of Casing	From (Feet)	To (Feet)	PERFORATIONS		
				Kind Size	From (Feet)	To (Feet)
7 7/8	6 5/8 17.02	2+	124	None		
5 5/8	4 1/2 Plastic 200#	7-	693	3/16 holes	537 657	557 687



1/4 Sec. 4
T. 3 N. R. 23 E. S. 4

Static water level 150 ft.*
Pumping water level 370 ft.*
at 18 gallons per minute,
measured 120 minutes after pumping
began.

*Measured from ground level.
Well developed by Pia E. Bailey
for 7 hours.

Power..... Pump..... HP
Remarks: (Gravel packing, cementing,
packers, type of shutoff)

Two rubber packers were
set in this hole one at
600 ft & 510

INDICATE LOCATION OF WELL AND PLACE OF USE, IF POSSIBLE.
EACH SMALL SQUARE REPRESENTS 40 ACRES.

Driller's Signature Red L. Haugan

Driller's Address Box 32 Fishtail, Mont.

LICENSE NO. 27

Top of Ground (Elev. above sea level)		
From (Feet)	To (Feet)	
0	1	Top Soil
1	25	Brown Sandstone
25	35	Gray Shale
35	58	Gray Sandstone
58	120	Gray Shale
120	128	Gray Sandstone
128	287	Gray Shale
287	355	Very sandy Shale
355	442	Gray Shale
442	470	Sandy Shale w/Block
470	485	Sandstone w/Block
485	585	Sandy Shale
585	624	Sandy Shale 3 ft
624	693	Great Green Sandstone (Water)

The Water is coming from the
Early Sandstone. It could not
fall any more could not
fall below 360 ft.

693 Show exact depth of bottom

51,739

919851

STATE OF MONTANA, }
 County of Yellowstone, } ss.
 This instrument was filed in my office
 this NOV 2 1972 of 19
 at 1:40 o'clock P M.
 MERRILL A. KLUNDT
 County Clerk & Recorder
 By [Signature] Deputy

20

GAZETTE 1965
T. 3N R. 23E
County Yellowstone

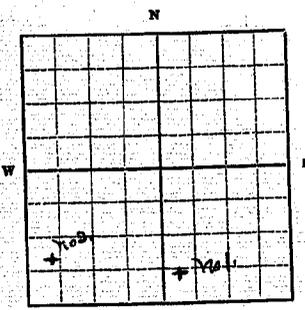
File No. _____
STATE WATER CONSERVATION BOARD
DUPLICATE

DEC 30 1965
STATE OF MONTANA
ADMINISTRATOR OF GROUNDWATER CODE
OFFICE OF STATE ENGINEER

Billie _____ McDermott
Butzorn _____ McNulty
Coyle _____ Merton
Darlington _____ Sullivan
Dickert _____

Declaration of Vested Groundwater Rights
(Under Chapter 21, Montana Session Laws, 1965)

1. W.L. Staags of 732 Ave. F Billings
(Name of Appropriator) (Address) (Town)
County of Yellowstone State of Montana
have appropriated groundwater according to the Montana laws in effect prior to January 1, 1962, as follows:



S 5 Sec. 5 T. 3N R. 23E.
Indicate point of appropriation and place of use, if possible. Each small square represents 10 acres.

- 2. The beneficial use on which the claim is based. Stock
- 3. Date or approximate date of earliest beneficial use; and how continuous the use has been. No. 1. 1917 used till '43
No. 2. 1943 continuous
- 4. The amount of groundwater claimed (in miner's inches or gallons per minute) No. 1 - 150 gallons
No. 2 - 200 gallons
- 5. If used for irrigation, give the acreage and description of the lands to which water has been applied and name of the owner thereof. No. 1 - used water garden
1920's.
- 6. The means of withdrawing such water from the ground and the location of each well or other means of withdrawal. No. 1 wind mill
No. 2 wind mill

- 7. The date of commencement and completion of the construction of the well, wells, or other works for withdrawal of groundwater. No. 1 Not Known
No. 2. 1943
- 8. The depth of water table. No. 1 - approx 100 ft No. 2. 30 ft.
- 9. So far as it may be available, the type, size and depth of each well or the general specifications of any other works for the withdrawal of groundwater. No. 1 6 in. - Not Known
No. 2 7 in. - 30 ft.
- 10. The estimated amount of groundwater withdrawn each year. Not Known
- 11. The log of formations encountered in the drilling of each well if available. Not
- 12. Such other information of a similar nature as may be useful in carrying out the policy of this act, including reference to book and page of any county record. NONE

Signature of Owner W.L. Staags
Date Dec. 27, 1965

Three copies to be filed by the owner with the County Clerk and Recorder of the county in which the well is located. Please answer all questions. If not applicable, so state, otherwise the form will be returned. Original to the County Clerk and Recorder; duplicate to the State Engineer; Triplicate to the School of Mines and Quadruplicate for the Appropriator.

40212

769063

STATE OF MONTANA
County of _____
This _____ day of _____ 1955
at _____
\$ 11.08 ✓

By _____
24

RECORDED & INDEXED

REGISTERED TO THE STATE OF MONTANA

RECORDED & INDEXED

RECORDED & INDEXED


T. 3 N R. 23 E
County Yellowstone

MONTANA BUREAU OF MINES AND GEOLOGY
Butte, Montana

RECEIVED
MAY 7 1961

WATER WELL LOG

STATE ENGINEER



Owner The Lauer Wood Address Broadview, Mont
Driller Albert Lush Address Hardy, Montana
Date Started Dec 17-60 Date Completed Dec
Location: Sec 6 T. 3 N R. 23 E sec SE

Type of well drilled Equipment used Cable Tool
(Dug, driven, bored, or drilled) (Churn drill, rotary, other)

Water use: Domestic Municipal Stock Irrigation
Industrial Drainage Other: _____

Casing: 1 ft. to 115 ft. Type Iron pipe Size 8 in
Casing: _____ ft. to _____ ft. Type _____ Size _____
Casing: _____ ft. to _____ ft. Type _____ Size _____

Perforated or Screened: Ft. 25 to ft. 115 Ft. _____ to ft. _____

Type of screen or perforations Inside the log slots 6 rows

Static Water level, for non-flowing well: 300 gal over flow per min per

Shut-in pressure, for flowing well: _____ lb./sq. in. on: _____ (date)

Pumping water level 184 feet at 600 gal per min

How tested: Centrif Pump

Length of test 5 hrs

Remarks: (Gravel packing, cementing, packers, type of shut-off, depth of shut-off)

(over)

File No. 3N R 23E

DUPLICATE

County Yellowstone

LOG

MAR 29 1966

STATE OF MONTANA
ADMINISTRATOR OF GROUNDWATER CODE
OFFICE OF STATE ENGINEER

Top of Ground 0-6 Top Soil & Br. Sandstone
(Elev. above sea level.....)

Notice of Completion of Groundwater Appropriation by Means of Well
DEVELOPED AFTER JANUARY 1, 1962
(Under Chapter 237, Montana Session Laws, 1961)

GALE Sandstone

Owner Thelmer Model Address Basadriens, Mont

Driller B.H. Drilling Address Fritchey, Mont

Date of Notice of appropriation of groundwater.....

Date well started 9/12/66 Date completed 9/16/66

6-56 Braun Sandstone Type of well Drilled Equipment used Churn Drill
(Dug, Driven, bored or drilled) (Churn drill, rotary or other)

56-62 Grey Sandstone Water use: Domestic Municipal Stock Irrigation
62-64 Braun Sandstone Industrial Drainage Other

Indicate on the diagram the character and thickness of the different strata met with in drilling, such as soil, clay, shale, gravel, rock or sand, etc. Show depth at which water is encountered, thickness and character of water-bearing strata and height to which the water rises in the well.

1 gal per min

64-73 Grey Sandstone

83-92 Grey shale

Size of Drilled Hole	Size and Weight of Casing	From (Feet)	To (Feet)	PERFORATIONS		
				Head Size	From (Feet)	To (Feet)
6 inch	6 5/8 17#	1-	18	NONE		

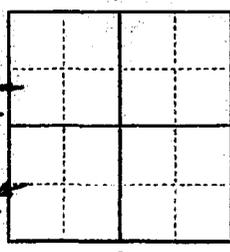
92-133 Hard Sand & shale

133-142 Soft Grey Clay

142-148 Grey shale

148-152 Sand & Soapstone

152-158 Hard Grey Shale



Static Water Level for non-flowing well _____ feet.

Shut-in Pressure for Flowing Well 60 feet

Pumping Water Level _____ feet at _____ gal. per minute.

Discharge in gal. per min. of flowing well _____ 50

How Tested.....
Length of Test.....

Remarks: (Gravel packing, cementing, packers, type of shutoff) Druse Casing 12 ft into GALE Sandstone cemented to top of casing - welded head 1 ft below surface of ground. (Continue on reverse side)

Section 3N R 23E

Indicate location of well and place of use, if possible. Each small square represents 40 acres.

area central

USE—If used for irrigation, industrial, drainage or other. Explain, state number of acres and location or other data (i.e.: Lot, Block and Addition).

Show exact depth of bottom.

152 ft.

This form to be prepared by driller, and three copies to be filed by the owner with the County Clerk and Recorder in the county in which the well is located, tissue copy to be retained by driller.

Please answer all questions. If not applicable, so state, otherwise the form will be returned.

No 27
Driller's License Number

Red J. Hargony
Driller's Signature

43, 994

816902

STATE OF MONTANA,
County of Yellowstone,
MAR 15 1968

CO. 4 A

Jew
20

File No.

T. 3 N. R. 23 E

DUPLICATE

County Yellowstone

LOG

MAR 19 1968

STATE OF MONTANA
ADMINISTRATOR OF GROUNDWATER CODE
OFFICE OF STATE ENGINEER

Notice of Completion of Groundwater
Appropriation by Means of Well
DEVELOPED AFTER JANUARY 1, 1962

Under Chapter 237, Montana Session Laws, 1961)

Owner Thelma Masdal Address Broadview Court

Driller B. H. Dilling Address Fichtelberg, Mont.

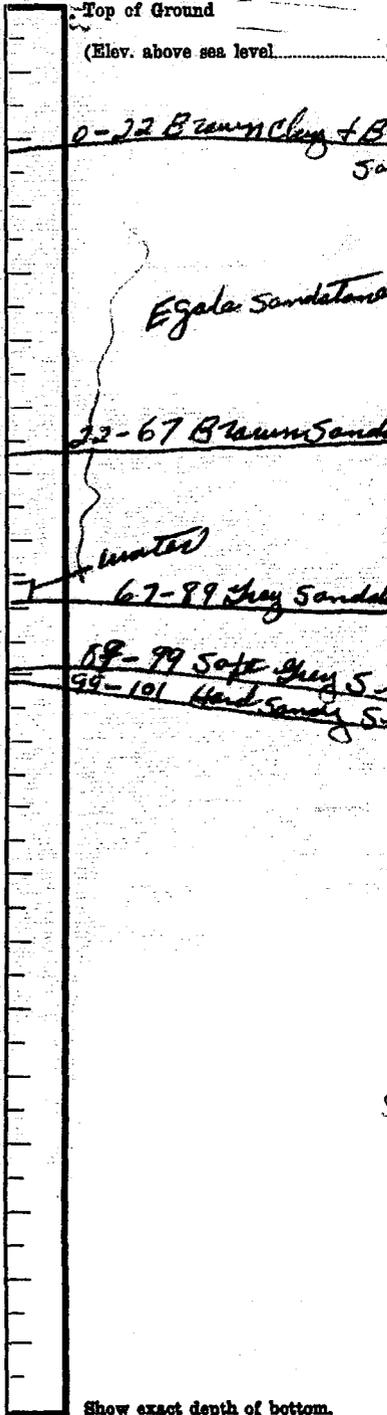
Date of Notice of appropriation of groundwater.....

Date well started 9/17/66 Date completed 9/20/66

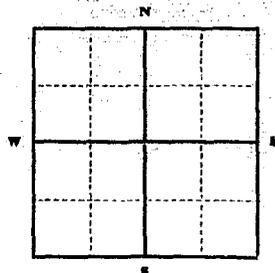
Type of well Drilled Equipment used Churn Drill
(Dug, Driven, bored or drilled) (Churn drill, rotary or other)

Water use: Domestic Municipal Stock Irrigation
Industrial Drainage Other

Indicate on the diagram the character and thickness of the different strata met with in drilling, such as soil, clay, shale, gravel, rock or sand, etc. Show depth at which water is encountered, thickness and character of water-bearing strata and height to which the water rises in the well.



Size of Drilled Hole	Size and Weight of Casing	From (Feet)	To (Feet)	PERFORATIONS		
				Kind Size	From (Feet)	To (Feet)
8 inch	8 7/8	1+	24			
7 ft	2 1/2	6-	101	3/16	80	90
1 1/2 ft	6 inch	Plastic				
1 1/2 ft	1 1/2					



Static Water Level for non-flowing well 30 feet.
Shut-in Pressure for Flowing Well.....
Pumping Water Level 50 feet
at 30 gal. per minute.
Discharge in gal. per min. of flowing well

How Tested Bailer
Length of Test 1 hr.

Remarks: (Gravel packing, cementing, packers, type of shutoff) Could not bail water below 50 ft.

(Continue on reverse side)

USE—If used for irrigation, industrial, drainage or other. Explain, state number of acres and location or other data (i.e.: Lot, Block and Addition).

Show exact depth of bottom.
101 ft.

This form to be prepared by driller, and three copies to be filed by the owner with the County Clerk and Recorder in the county in which the well is located, tissue copy to be retained by driller.

Please answer all questions. If not applicable, so state, otherwise the form will be returned.

No 27
Driller's License Number
Red L. Hargan
Driller's Signature

43.994

816903

STATE OF MONTANA }

County of Yellowstone, ss.

(This instrument was filed in my office

this MAR 15 1968

at 10.26 o'clock

of the day.

By [Signature]
County Clerk

[Faint, mostly illegible text and markings, possibly a map or survey description, covering the majority of the page.]

OR

File No. STATE WATER CONSERVATION BOARD

T. 31 R. 23 E

DUPLICATE

DEC 30 1965

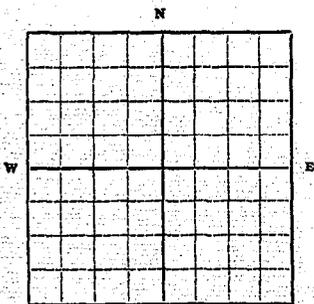
County Yellowstone

Billie _____ McDermott _____
 Butzwin _____ ADMINISTRATOR OF GROUNDWATER CODE
 Coyie _____ Marten _____ OFFICE OF STATE ENGINEER
 Darlinton _____ Sullivan _____
 Dickert _____

Declaration of Vested Groundwater Rights

(Under Chapter 21, Montana Session Laws, 1965)

1. W. D. Stigge (Name of Appropriator), of 732 ave 7 Billings (Address) (Town)
 County of Yellowstone State of Montana
 have appropriated groundwater according to the Montana laws in effect prior to January 1, 1962, as follows:



$\frac{1}{4}$ Sec. 6 T31R23E

Indicate point of appropriation and place of use, if possible. Each small square represents 10 acres.

- The beneficial use on which the claim is based Feedstock
- Date or approximate date of earliest beneficial use; and how contiguous the use has been Since drilled in 1940-
- The amount of groundwater claimed (in miner's inches or gallons per minute) 200 Gallons
- If used for irrigation, give the acreage and description of the lands to which water has been applied and name of the owner thereof none
- The means of withdrawing such water from the ground and the location of each well or other means of withdrawal Electric pumps

- The date of commencement and completion of the construction of the well, wells, or other works for withdrawal of groundwater 1940
- The depth of water table 200'
- So far as it may be available, the type, size and depth of each well or the general specifications of any other works for the withdrawal of groundwater.
- The estimated amount of groundwater withdrawn each year Not known
- The log of formations encountered in the drilling of each well if available NONE
- Such other information of a similar nature as may be useful in carrying out the policy of this act, including reference to book and page of any county record NONE

Signature of Owner W. D. Stigge
 Date Dec 27, 1965

Three copies to be filed by the owner with the County Clerk and Recorder of the county in which the well is located.

Please answer all questions. If not applicable, so state, otherwise the form will be returned.

Original to the County Clerk and Recorder; duplicate to the State Engineer; Triplicate to the School of Mines and Quadruplicate for the Appropriator.

40213

769064

STATE OF MONTANA ss.
County of Yellowstone

This instrument was filed in my office
this DEC 22 1965 of _____ 19
at 11:09 o'clock A.

Wilson S. Leasing
County Clerk & Recorder

By [Signature] Deputy

24

GV

File No.

T. 3 N R 23 E
County Yellowstone

DUPLICATE

STATE OF MONTANA
ADMINISTRATOR OF GROUNDWATER CODE
OFFICE OF STATE ENGINEER

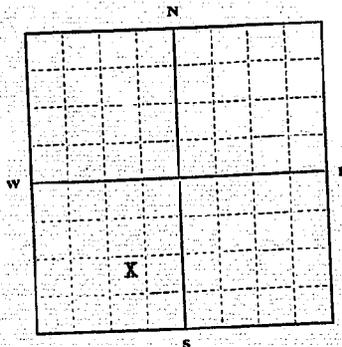
RECEIVED
DEC 20 1963

Declaration of Vested Groundwater Rights

(Under Chapter 237, Montana Session Laws, 1961)

STATE ENGINEER

1. Wm. Spidel, President,
Roberts Loan & Cattle Company, of Box 507
(Name of Appropriator) (Address) (Town)
County of Musselshell State of Montana
have appropriated groundwater according to the Montana laws in effect prior to January 1, 1962, as follows:



SE 1/4 SW Sec. 9 T. 3 N. R. 23 E

Indicate point of appropriation and place of use, if possible. Each small square represents 10 acres.

2. The beneficial use on which the claim is based Stock Water.
3. Date or approximate date of earliest beneficial use; and how continuous the use has been Circa 1920. Continuous Use.
4. The amount of groundwater claimed (in miner's inches or gallons per minute) 10 gallons per minute.
5. If used for irrigation, give the acreage and description of the lands to which water has been applied and name of the owner thereof None.
6. The means of withdrawing such water from the ground and the location of each well or other means of withdrawal Well.
7. The date of commencement and completion of the construction of the well, wells, or other works for withdrawal of groundwater Circa 1920.
8. The depth of water table Unknown.
9. So far as it may be available, the type, size and depth of each well or the general specifications of any other works for the withdrawal of groundwater Drilled well. 60 foot depth. 40 foot water level. Withdrawal by sucker rod.
10. The estimated amount of groundwater withdrawn each year 350,000 gallons.
11. The log of formations encountered in the drilling of each well if available None.
12. Such other information of a similar nature as may be useful in carrying out the policy of this act, including reference to book and page of any county record None.

Signature of Owner Wm. Spidel **President**
Roberts Loan & Cattle Company
Date December 16, 1963

Three copies to be filed by the owner with the County Clerk and Recorder of the county in which the well is located.

Please answer all questions. If not applicable, so state, otherwise the form will be returned.

Original to the County Clerk and Recorder; Duplicate to the State Engineer; Triplicate to the Montana Bureau of Mines and Geology, and Quadruplicate for the Appropriator.

11058

720386

STATE OF MONTANA,
County of _____
I, _____, County Clerk, do hereby certify that the within and foregoing is a true and correct copy of the original as the same appears in my office.
DEC 18 1963
1:42
County Clerk & Recorder
By Jaw Deputy
202

7
R
ds
of
ca-
ith-
ther
cer
ding
dent
963
located.
reau of
11058

12

File No.

T 3 N R 23 E

DUPLICATE

County Yellowstone

STATE OF MONTANA
ADMINISTRATOR OF GROUNDWATER CODE
OFFICE OF STATE ENGINEER

RECEIVED
DEC 20 1963

STATE ENGINEER

Notice of Completion of Groundwater Appropriation Without Well

(Under Chapter 237 Montana Session Laws, 1961)

Date of Appropriation of Groundwater 1940.


Owner Roberts Loan & Cattle Company Address Roundup, Montana

Contractor (if any) None

Address of Contractor None

Date Started None Date Completed None

Describe means of obtaining groundwater without a well "as by sub-irrigation and other natural processes". Include depth to water when applicable. Spring with dredged earth tank. Depth to water: 8 feet below ground level.



SE 1/4 SE Sec. 12 T. 3N R. 23E

Indicate point of appropriation and place of use, if possible.

Quantity of water developed and used with explanation of method used to measure or estimate such amount. If use is intermittent estimate approximate lengths of periods of use. 2 gallons per minute. Estimated by cattle consumption.

Signature of Owner W. S. Beckel President
Roberts Loan & Cattle Company
Date December 16, 1963

This form to be prepared by contractor (if any), otherwise by the owner.

Three copies of this notice are to be filed with the County Clerk and Recorder of the county in which the works are located.

Please answer all questions. If not applicable, so state, otherwise the form will be returned.

Original to the County Clerk and Recorder; duplicate to the State Engineer; Triplicate to the Montana Bureau of Mines and Geology and Quadruplicate for the Appropriator.

11060

12

one
RECEIVED
DEC 20 1963
ENGINEER

Montana

well as by
depth to
d earth
elow

n of method
intermittent

illons

consump-

resident

6, 1963

in which the

the Montana

720388

STATE OF MONTANA,
County of Yellowstone.

This instrument was filed in my off

this DEC 18 1963 19

at 1:45 A

County Clerk & Recorder

By Jaw Deputy

2-00

11060

File No. 200191

MONTANA WATER RESOURCES BOARD
RECEIVED

T. T N R 23 E

TRIPLICATE

MAR-20 1970

County Stillwater
Yellowstone

LOG

STATE OF MONTANA
ADMINISTRATOR OF GROUNDWATER CODE
OFFICE OF STATE ENGINEER

Top of Ground 0-5 Top Soil
(Elev. above sea level)

**Notice of Completion of Groundwater
Appropriation by Means of Well**
DEVELOPED AFTER JANUARY 1, 1961

(Under Chapter 237, Montana Session Laws, 1961)

10-21 V. Hard
Buff Sandstone

Owner Larry K. T. Branch Address Malt, Mont.

21-31 Soft Buff Sandstone

Driller B & H Drilling Address Fishtail, Mont

31-40 Sandy grey shale

Date of Notice of appropriation of groundwater

Date well started 11/11/69 Date completed 2/12/70

Type of well Drilled Equipment used Churn drill
(Dug, driven, bored or drilled) (Churn drill, rotary or other)

STATE OF MONTANA
COUNTY OF STILLWATER

Water use: Domestic Municipal Stock Irrigation
Industrial Drainage Other


I hereby certify that the above instru-
ment was duly and properly filed in my office
on the 19 day of March
A. D. 1970, at 12:15 o'clock P.M.

Indicate on the diagram the character and thickness of the different strata
met with in drilling, such as soil, clay, shale, gravel, rock or sand, etc. Show
depth at which water is encountered, thickness and character of water-bearing
strata and height to which the water rises in the well.

Thomas J. Row
COUNTY RECORDER

Size of Drilled Hole	Size and Weight of Casing	From (Feet)	To (Feet)	PERFORATIONS		
				Kind Size	From (Feet)	To (Feet)
<u>6 3/4</u>	<u>18.97</u>	<u>19+</u>	<u>10 1/2</u>			
<u>4 1/2</u>	<u>Plastic</u>	<u>19+</u>	<u>265 1/2</u>	<u>3/16</u>	<u>215</u>	<u>225</u>
				<u>1/8</u>	<u>250</u>	<u>260</u>

40-218 Soft Grey Shale
218-226 Hard Grey Sandstone



Static Water Level for non-flowing well 32 feet.

Shut-in Pressure for Flowing Well

Pumping Water Level 260 feet
at 3 gal. per minute.

Discharge in gal. per min. of flowing well

How Tested Bailey
Length of Test 2 hrs

Remarks: (Gravel packing, cementing, pack-
ers, type of shutoff) Drilled 19 ft

N 1/4 Sec. 18 T 23 N R 23 E
Indicate location of well and
place of use, if possible. Each
small square represents 40
acres.

in hay. Then
took it out down
and put 1 1/2 inch well
made 3/16 water pack at 150 ft.

(Continue on reverse side)

USE—If used for irrigation, industrial, drainage or other. Explain, state
number of acres and location or other data (i.e.: Lot, Block and Addi-
tion).

Show exact depth of bottom.

265 1/2 ft.

This form to be prepared by driller, and three copies to be filed by the owner with the
County Clerk and Recorder in the county in which the well is located, tissue copy to be
retained by driller.

Please answer all questions. If not applicable, so state, otherwise the form will be
returned.

No 27
Driller's License Number

David Hargany
Driller's Signature

16262

File No.

T.....R.....

ORIGINAL

County.....


STATE OF MONTANA
ADMINISTRATOR OF GROUNDWATER CODE
OFFICE OF STATE ENGINEER

RECEIVED
JAN 2 1964

DECLARATION OF VESTED GROUNDWATER RIGHTS
(Under Chapter 237, Montana Session Laws, 1961) STATE ENGINEER

1. Ross Ballard, of Molt - Mont
(Name of Appropriator) (Address) (Town)

County of Yellowstone State of Mont
have appropriated groundwater according to the Montana laws in effect prior to
January 1, 1962, as follows:



SE - Sec 27 T 33 N 23 E
Indicate point of appropriation
and place of use, if possible.
Each small square represents
10 acres.

2. The beneficial use on which the claim is based
Stock Well

3. Date or approximate date of earliest beneficial
use; and how continuous the use has been
May 1960 to July 1960

4. The amount of groundwater claimed (in miner's
inches or gallons (per minute - 7 gal))

5. If used for irrigation, give the acreage and
description of the lands to which water has been
applied and name of the owner thereof
Not used for irrigation

6. The means of withdrawing such water from the
ground and the location of each well or other
means of withdrawal
Wind Mill

7. The date of commencement and completion of the construction of the well, wells,
or other works for withdrawal of groundwater
June 1 1960 to July 1960

8. The depth of water table - 265

9. So far as it may be available, the type, size and depth of each well or the gen-
eral specifications of any other works for the withdrawal of groundwater -
Water raises 265 ft

10. The estimated amount of groundwater withdrawn each year - 2500 barrels

11. The log of formations encountered in the drilling of each well if available
Unknown

12. Such other information of a similar nature as may be useful in carrying out the
policy of this act, including reference to book and page of any county record
Yellowstone Valley Court House
Signature of Owner - Ross Ballard
Date Dec 31 1963

Three copies to be filed by the owner with the County Clerk and Recorder of the
county in which the well is located.
Please answer all questions. If not applicable, so state, otherwise the form will
be returned.
Original to the County Clerk & Recorder; Duplicate to the State Engineer; Triplicate
to the Montana Bureau of Mines and Geology, and Quadruplicate for the appropriator

721672

STATE OF MONTANA,
County of Yellowstone,)
This instrument DEC 31 1963 in my office
this day of 19
at 2:38 o'clock P M.
Eugene M. [unclear]
By [Signature] Deputy
8900

N-3

File No.

DUPLICATE

Location 7

RECEIVED

FEB 11 1964

3N R 24E
2
County *Yellowstone*

STATE OF MONTANA
STATE ENGINEER
ADMINISTRATOR OF GROUNDWATER CODE
OFFICE OF STATE ENGINEER

RECEIVED
DEC 30 1963


STATE ENGINEER

Notice of Completion of Groundwater Appropriation Without Well

(Under Chapter 237 Montana Session Laws, 1961)

Date of Appropriation of Groundwater 1945
Owner Fred C. Dravs Address Broadview, Mont.
Contractor (if any) none
Address of Contractor _____
Date Started 1945 Date Completed 1945

Describe means of obtaining groundwater without a well "as by sub-irrigation and other natural processes". Include depth to water when applicable. A spring



Quantity of water developed and used with explanation of method used to measure or estimate such amount. If use is intermittent

estimate approximate lengths of periods of use. No guess
the spring to put out two (2) gallons
a minute.

NE 1/4 Sec 2 T3N R24E
Indicate point of appropriation and place of use, if possible.

Signature of Owner Fred C. Dravs
Date Dec 28 - 1963

This form to be prepared by contractor (if any), otherwise by the owner.
Three copies of this notice are to be filed with the County Clerk and Recorder of the county in which the works are located.

Please answer all questions. If not applicable, so state, otherwise the form will be returned.
Original to the County Clerk and Recorder; duplicate to the State Engineer; Triplicate to the Montana Bureau of Mines and Geology and Quadruplicate for the Appropriator.

RECORDED
INDEXED

DEC 30 1908

721135

STATE OF MONTANA,
County of Yellowstone,

This instrument was filed in my office
this 30th day of December, 1908.

at _____ o'clock _____ M.

James S. Hedding,
County Clerk & Recorder

James S. Hedding

GW

File No.

DUPLICATE

T. 30 R. 24 2

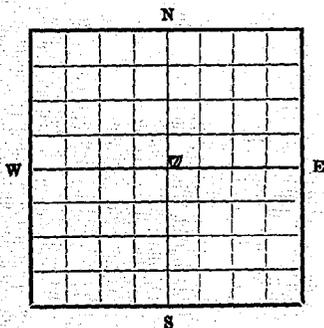
County

STATE OF MONTANA
ADMINISTRATOR OF GROUNDWATER CODE
OFFICE OF STATE ENGINEER

RECEIVED
DEC 30 1963

Declaration of Vested Groundwater Rights STATE ENGINEER
(Under Chapter 237, Montana Session Laws, 1961)

1. **Fred C. Dreys**, of **Broadview**
(Name of Appropriator) (Address) (Town)
County of **Yellowstone** State of **Montana**
have appropriated groundwater according to the Montana laws in effect prior to January 1, 1962, as follows:



72.6% Sec. 2 T. 24 R. 24

Indicate point of appropriation and place of use, if possible. Each small square represents 10 acres.

2. The beneficial use on which the claim is based **Water livestock, water three (3) lawns and gardens, four (4) households**
3. Date or approximate date of earliest beneficial use; and how continuous the use has been **1928 Constantly**

4. The amount of groundwater claimed (in miner's inches or gallons per minute) **20 gallons per minute**

5. If used for irrigation, give the acreage and description of the lands to which water has been applied and name of the owner thereof **Two (2) acres of lawns and gardens inclusive.**

6. The means of withdrawing such water from the ground and the location of each well or other means of withdrawal **Electric pump. Section 2; 3 North 24 East.**

7. The date of commencement and completion of the construction of the well, wells, or other works for withdrawal of groundwater **Before 1928.**

8. The depth of water table **Thirty-eight (38) feet**

9. So far as it may be available, the type, size and depth of each well or the general specifications of any other works for the withdrawal of groundwater **Eight (8) inch drilled hole. Thirty-eight (38) feet deep.**

10. The estimated amount of groundwater withdrawn each year **10,512,000**

11. The log of formations encountered in the drilling of each well if available **Not available.**

12. Such other information of a similar nature as may be useful in carrying out the policy of this act, including reference to book and page of any county record **none**


Signature of Owner *Fred C. Dreys*
Date *Dec 26 - 1963*

Three copies to be filed by the owner with the County Clerk and Recorder of the county in which the well is located.

Please answer all questions. If not applicable, so state, otherwise the form will be returned.

Original to the County Clerk and Recorder; duplicate to the State Engineer; Triplicate to the School of Mines and Quadruplicate for the Appropriator.

720988



STATE OF MONTANA
County of Yellowstone

This instrument of title was recorded in my office
this 13th day of Dec 1963

Jan 20

Notarized by this authority
of the State of Montana

Notary Public
State of Montana

GW-

File No.

T 3 N R 24 E 2

DUPLICATE

County Yellowstone

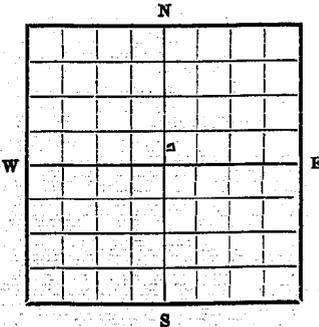
STATE OF MONTANA
ADMINISTRATOR OF GROUNDWATER CODE
OFFICE OF STATE ENGINEER

RECEIVED
DEC 30 1963

Declaration of Vested Groundwater Rights
(Under Chapter 237, Montana Session Laws, 1961)

STATE ENGINEER

1. Fred C. Dravs, of Broadview
(Name of Appropriator) (Address) (Town)
County of Yellowstone State of Montana
have appropriated groundwater according to the Montana laws in effect prior to January 1, 1962, as follows:



22. 1/4 Sec. 2, T. 24 N. R. 24 E.

Indicate point of appropriation and place of use, if possible. Each small square represents 10 acres.

- 2. The beneficial use on which the claim is based Water one (1) acre garden and trees inclusive.
- 3. Date or approximate date of earliest beneficial use; and how continuous the use has been 1950 - summers
- 4. The amount of groundwater claimed (in miner's inches or gallons per minute) Two gallons per minute average during summer
- 5. If used for irrigation, give the acreage and description of the lands to which water has been applied and name of the owner thereof One (1) acre garden and trees inclusive
- 6. The means of withdrawing such water from the ground and the location of each well or other means of withdrawal Electric pump. Section 2, 3 North 24 East.

- 7. The date of commencement and completion of the construction of the well, wells, or other works for withdrawal of groundwater 1950
- 8. The depth of water table thirty (30) feet
- 9. So far as it may be available, the type, size and depth of each well or the general specifications of any other works for the withdrawal of groundwater Dug well; four (4) feet; 30 feet deep.
- 10. The estimated amount of groundwater withdrawn each year 270,000 gallons
- 11. The log of formations encountered in the drilling of each well if available none available
- 12. Such other information of a similar nature as may be useful in carrying out the policy of this act, including reference to book and page of any county record none

Signature of Owner Fred C. Dravs

Date Dec 26 1963

Three copies to be filed by the owner with the County Clerk and Recorder of the county in which the well is located.

Please answer all questions. If not applicable, so state, otherwise the form will be returned.

Original to the County Clerk and Recorder; duplicate to the State Engineer; Triplicate to the School of Mines and Quadruplicate for the Appropriator.

2

720985

STATE OF MONTANA
 County Clerk & Recorder
 This is to certify that
 this 10-35 A 11
 County Clerk & Recorder
 B. John Deputy
20

...
 ...
 ...
 ...
 ...

...
 ...
 ...
 ...
 ...

GW-4

File No.

DUPLICATE

T 3 N R 24 E 3
County Yellowstone

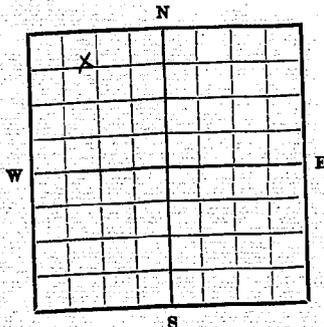
STATE OF MONTANA
ADMINISTRATOR OF GROUNDWATER CODE
OFFICE OF STATE ENGINEER

RECEIVED

Declaration of Vested Groundwater Rights
(Under Chapter 287, Montana Session Laws, 1961)

STATE ENGINEER

1. Edward Van Slyke, of Broodview, (Name of Appropriator) (Address) (Town)
County of Yellowstone State of Montana
have appropriated groundwater according to the Montana laws in effect prior to January 1, 1962, as follows:



NW 1/4 Sec. 3, T. 3 N R. 24 E

Indicate point of appropriation and place of use, if possible. Each small square represents 10 acres.

- 2. The beneficial use on which the claim is based water stocks, irrigate garden
- 3. Date or approximate date of earliest beneficial use; and how continuous the use has been prior to 1908 has been unconstant use since
- 4. The amount of groundwater claimed (in miner's inches or gallons per minute) 2-3 gallon a minute
- 5. If used for irrigation, give the acreage and description of the lands to which water has been applied and name of the owner thereof just about 1/4 acre in some location as well
- 6. The means of withdrawing such water from the ground and the location of each well or other means of withdrawal in inches, hand pump, summer pressure system

- 7. The date of commencement and completion of the construction of the well, wells, or other works for withdrawal of groundwater prior to 1908
- 8. The depth of water table about 20 ft. or less
- 9. So far as it may be available, the type, size and depth of each well or the general specifications of any other works for the withdrawal of groundwater dug well, 8 foot holes, and about 20 feet deep
- 10. The estimated amount of groundwater withdrawn each year 10,000
- 11. The log of formations encountered in the drilling of each well if available loam and shale
- 12. Such other information of a similar nature as may be useful in carrying out the policy of this act, including reference to book and page of any county record none

Signature of Owner Edward Van Slyke
Date Feb. 5, 1962

Three copies to be filed by the owner with the County Clerk and Recorder of the county in which the well is located.

Please answer all questions. If not applicable, so state, otherwise the form will be returned.

Original to the County Clerk and Recorder; duplicate to the State Engineer; Triplicate to the School of Mines and Quadruplicate for the Appropriator.

700191

STATE OF MONTANA }
County of Yellowstone } ss.

This instrument was filed in my office

5EB of 1968 19

2:04 o'clock P M.

CHRIS RUBICH, County Recorder

By Jaw Deputy

2nd

